

#### **DOCKET ITEM #6** Special Use Permit #2009-0071 107 Stewart Avenue – Substandard Lot Construction

| Application                        | General Data        |                             |
|------------------------------------|---------------------|-----------------------------|
| Request:                           | Planning Commission |                             |
| Consideration of a request to      | Hearing:            | March 2, 2010               |
| construct a single family dwelling | City Council        |                             |
| on a substandard lot               | Hearing:            | March 13, 2010              |
| Address:                           | Zone:               | R2-5/Single and Two- Family |
| 107 Stewart Avenue                 |                     |                             |
| Applicant: Daniel Quigley          | Small Area Plan:    | Potomac West                |
|                                    |                     |                             |

Staff Recommendation: APPROVAL subject to compliance with all applicable codes and ordinances and the recommended permit conditions found in Section III of this report.

Staff Reviewers: Nathan Randall nathan.randall@alexandriava.gov

PLANNING COMMISSION ACTION, MARCH 2, 2010: On a motion by Commissioner Fossum, seconded by Commissioner Wagner, the Planning Commission voted to recommend approval of the request, deleting condition #5, and subject to compliance with all applicable codes, ordinances, and staff recommendations. The motion carried on a vote of 7 to 0.

Reason: The Planning Commission agreed with staff analysis and agreed to the applicant's request to keep his driveway at its existing length.

#### Speakers:

Daniel Quigley, applicant, spoke in favor of the request.

#### **CITY COUNCIL ACTION:**





SUP #2009-0071

02/02/10



#### I. DISCUSSION

#### **REQUEST**

The applicant, Daniel Quigley, requests special use permit approval to construct a single-family dwelling on a substandard lot.

#### SITE DESCRIPTION

The subject property is one lot of record with 47 feet of frontage on Stewart Avenue, 110 feet of depth and a total lot area of 5,170 square feet. The site is currently developed with a one-story single-family dwelling.

The property is surrounded by primarily single-family residential uses, although the City of Alexandria Department of Human Services building is located immediately to the south and one property away to the west. Additional commercial uses exist a short distance to the west along Mt. Vernon Avenue.



#### **PROPOSAL**

The applicant proposes to remove the existing home on the property and construct a new twostory single-family dwelling. The proposed dwelling, which is pre-fabricated in construction components, measures approximately 1,700 square feet and will include a front porch similar to the existing. The applicant has worked with staff and the community to modify the design for the new house.

#### **ZONING**

The subject property is located in the R2-5 zone, which requires a minimum lot size of 5,000 square feet, a minimum lot frontage of 40 feet, and a minimum lot width of 50 feet for a single-family dwelling. The lot exceeds the minimum size and lot frontage requirements but at 47 feet wide falls three feet short of meeting the required minimum lot width for the zone. The lot is therefore considered substandard and subject to infill regulations for a substandard lot.

The provisions of Section 12-900 of the Zoning Ordinance, regarding developed substandard lots, apply in this case, as opposed to those of Section 12-400 (substandard regulations for undeveloped lots), because the lot is already developed. More specifically, Section 12-901(C) requires a Special Use Permit for the demolition and construction of a dwelling that exceeds the floor area of the existing dwelling by more than 10%, which is the case here. This section also requires a finding by City Council "that the proposed development will be compatible with the existing neighborhood character in terms of bulk, height, and design."

The proposal meets building height, threshold height, FAR, and yard requirements with the exception of the front yard, which, under infill requirements, should measure 17.43 feet instead of the 16.7 feet as proposed.

The following table further illustrates the significant zoning elements associated with this proposal.

|                  | Requir   | Proposal                                   |          |
|------------------|--|--|----------|
| Lot Size         | 5,000 SF Min                                       |  | 5,170 SF |
| Lot Width        | 50'  | Min  | 47'      |
| Lot Frontage     | 40'  | Min  | 47'      |
| Front Yard       | Established setback                                | 17.43'                                     | 16.7'    |
| Side Yard (East) | 1:3 with 8' 8'                                     |  | 13.1'    |
| Side Yard (West) | 1:3 with 8'<br>min                                 | 8'   | 10'      |
| Rear Yard        | 1:1 with 7'<br>min                                 | 23.3'                                      | 49'      |
| Building Height  | Max Prevailing plus 20% OR 25' whichever is higher | 20.59' + 20%<br>= 24.71'<br>OR <u>25</u> ' | 23.3'    |
| Threshold Height | Max Prevailing plus 20%  3.86' + 20% = 4.63'       |  | 3.8'     |
| FAR              | 0.45   |  | 0.30     |

#### **PARKING**

Pursuant to Section 8-200(A)(1) of the zoning ordinance, a minimum of two parking spaces are required for single family detached dwellings. The applicant meets this requirement with tandem parking in the existing driveway on site.

#### MASTER PLAN DESIGNATION

The proposed use is consistent with the Potomac West Small Area Plan chapter of the Master Plan which designates the property for residential use.

#### HISTORIC DISTRICT

The subject property is located within the Town of Potomac National Register Historic District. The existing one-story dwelling has been identified as a "contributing structure", meaning that various architectural elements contribute to the historic character of the district. The Town of Potomac is a significant example of early suburban development and is notable for its grid urban plan as well as excellent examples of a large variety of late 19<sup>th</sup> and early 20<sup>th</sup> century domestic architecture. As the National Register nomination states: "The 1920s…saw a predominance of bungalows of one to one-and-one-half stories in height. These, like the earlier four-squares and Queen Anne-style dwellings, promoted neighborliness with large front porches." (Section 7, p.4) The 1924 Arlington Directory described the town of Potomac as "suburban in nature, dotted with beautiful homes and happy families."

#### II. STAFF ANALYSIS

Staff supports the applicant's proposal to construct a new dwelling on his property. The applicant has worked with staff to create what staff believes is a good design solution for the significant event of demolishing a contributing structure in the Town of Potomac.

#### Demolition of Existing House

The existing house is a classic front gable bungalow from the Craftsman period (1905 – 1930). It is characterized by a low slope roof with broad overhanging eaves, ganged windows and highly textured siding and foundation finish materials. The full width, hip roof front porch in this example has the typical stone column base which extends from the ground to the top of the porch balustrade. Double hung windows in this period frequently have divided lights in the upper sash and a single pane of glass below. Beyond the subject property, the immediate area, the 100 block of Stewart, demonstrates several homes characteristic of the architectural period and of the Town of Potomac district generally. It is unfortunate therefore to review an application for the removal of the subject property, which retains its original size and style. Staff's analysis, however, is based on several additional facts.

First, although the subject dwelling retains its overall form and fenestration pattern, the majority of the surface materials on the exterior appear to have been altered in the recent past. Much of the original siding and trim have been replaced with modern synthetic materials and the porch railings, windows and the cornice have all been replaced in vinyl. Likewise, several of the other homes on the block have also been altered. There are a number of buildings with significant additions, typically in the rear, but not always, and other reconstruction or material changes throughout the block. It retains its charm because so many of the reconstruction efforts have been tastefully done, and maintain the design features of the original building and the Town of Potomac district.

Further, the Town of Potomac is a National Register historic district; it does not have the degree of regulatory control that attends a locally regulated district such as, for example, the Old & Historic Alexandria District or the Parker-Gray Historic District. There is no historic preservation review of demolition or changing of exterior features on buildings within the Town

of Potomac. Any of these houses may, in fact, be legally altered over time and historic fabric eroded to the point that they no longer contribute to the historic district. Second floor additions, for example, otherwise complying with zoning and building code requirements, can be constructed in the future which may compromise the ground hugging architectural character of the classic bungalow style.

Finally, the special use permit that is required here is one limited to the protection of neighborhoods from infill projects that are so large or out of character that they overwhelm a residential area. Section 12-901(C) requires a review for compatibility with the existing neighborhood character in terms of bulk, height and design. The lot in this case is substandard only in terms of lot width and only by three feet. If the lot were three feet wider, the approval process for the proposed dwelling would include no design analysis since the historic district is not BAR-regulated and because no SUP would be required. Under the infill SUP standard, staff has worked with the applicant to ensure that his proposed new house will be compatible with the neighborhood and the Town of Potomac Historic District.

#### Proposed House for 107 Stewart Avenue

The applicant seeks a larger home for his growing family who would like to remain residents of the City of Alexandria. The existing house, while a perfect example of Del Ray architectural style and charm, is very small. It is measures approximately 900 square feet in size and features two bedrooms and one bathroom. The applicant reports that a purported third bedroom is so small he uses it as a closet. While livable, the home is not convenient for a family. The applicant investigated the possibility of constructing either a rear or second-story addition to the home, but found that the costs for these options exceeded his budget. The proposed pre-fabricated home emerged as a less costly solution that would still give his family the additional living space it needs.

Staff believes that the design of the proposed dwelling is both compatible with the neighborhood and appropriate from a historic perspective. The height and mass of the building are easily within the established infill heights, including the threshold height, based on other homes on the block. The mass and scale of the proposed new home are also compatible. As to design, staff has worked with the applicant to emphasize the design elements of the original house and of the Town of Potomac generally.

The proposed structure is a one and one half story bungalow sharing many of the architectural features of the existing structure, including the period correct use of finish materials for the siding and gables. The owner proposes, in fact, to replicate the existing full width, one story, hip roof front porch in a similar location. The proposed four-over-one sash windows and three panel front door are characteristic of the Craftsman period and recall the historic bungalows nearby. While the pitch of the proposed roof is steeper than the existing house, its form is not uncommon in the district and the flanking shed roof dormers are present on many original examples of this style. With the second-story dormers being set back from the front of the dwelling on both sides, the dwelling has a reduced scale and massing compared to dwellings with a full second story. Even with the new second floor area, the proposed house is still very modest and compatible with the scale, mass and architectural character of its historic neighbors.

The current proposal includes several changes to design details in the original plans that the applicant made at staff's suggestions. For example, he has modified the design of the façade and especially the front porch. He proposes to re-use the shake-style siding from the existing house on the second story of the new house. The resulting two-tone color scheme can be found elsewhere in Del Ray, and is historically appropriate. The windows size and placement has been changed to be more evenly spaced compared to the original design and will feature wide trim and grills only on the upper sashes, consistent with the historic style found in Del Ray. The porch will now feature rectangular instead of spindled railings and supports. These design details are architectural features typically found in the neighborhood and the Town of Potomac historic district.

Given the scope of the special use permit review, and the compatibility of the proposed new house with its immediate neighborhood, staff recommends approval of the application.

#### **Conditions**

Staff has included several conditions to assist the final design of the new house. First, the detailing of both the front porch and the exposed portion of the foundation are two elements whose design compatibility could be made clearer. For example, staff would like to see the exposed portion of the new concrete foundation use a form liner to create a texture and pattern similar to that on the existing house and typical for the historic district. Condition #2 requires the applicant to submit detailed design proposals for staff's review and approval of those two features.

Second, the front yard setback should be changed to match the established front yards on the blockface. Condition #1 requires the applicant to shift the entire structure back by 0.73 feet (or approximately nine inches) to be in compliance with the infill requirements. Finally, Condition #3 requires the applicant to remove a portion of his existing concrete from the driveway in order to meet the Zoning Ordinance requirement that no driveway shall exceed 50% of any required yard, which in this case is the east side yard.

Despite some concern about demolishing the existing dwelling, on balance staff finds that the proposed dwelling has sufficient design features which are consistent with neighborhood character and represents a reasonable solution to the applicant's needs. Staff therefore recommends approval.

#### III. RECOMMENDED CONDITIONS

Staff recommends **approval** subject to compliance with all applicable codes and ordinances and the following conditions:

- 1. The applicant shall shift the entire dwelling, including the front porch, back on the property by 0.73 feet in order to comply with the front yard requirement of 17.43 feet, to the satisfaction of the Director of Planning & Zoning. (P&Z)
- 2. The design of the dwelling shall be substantially consistent with the submitted illustrations, including the January 29, 2010 addendum, as may be refined as provided in Condition #3. (P&Z)
- 3. Prior to building permit approval, the applicant shall submit information for the review and approval by the Director of Planning & Zoning regarding the porch detailing and materials and regarding the design and materials to be used for the exposed portion of the new concrete foundation. (P&Z)
- 4. A grading plan showing all improvements and alterations to the site must be approved by T&ES prior to issuance of a building permit. (T&ES)
- 5. CONDITION DELETED BY PLANNING COMMISSION: The grading plan shall show the removal of a portion of the existing driveway such that the driveway does not occupy more than 50% of the side yard to the satisfaction of the Director of Planning & Zoning. (P&Z)
- 6. The applicant shall be responsible for repairs to the adjacent city right-of-way if damaged during construction activity. (T&ES)
- 7. An erosion and sediment control plan must be approved by T&ES prior to any land disturbing activity greater than 2500 square feet. An erosion and sediment control bond shall be posted prior to release of the grading plan. (T&ES)
- 8. If construction of the residential unit results in land disturbing activity in excess of 2500 square feet, the applicant is required to comply with the provisions of Article XIII of the City's Zoning Ordinance for stormwater quality control. (T&ES)
- 9. No permanent structure may be constructed over any existing private and/or public utility easements. It is the responsibility of the applicant to identify any and all existing easements on the plan. (T&ES)
- 10. All improvements to the city right-of-way such as curbing, sidewalk, driveway aprons, etc. must be city standard design. (T&ES)

STAFF: Barbara Ross, Deputy Director, Department of Planning and Zoning;

Nathan Randall, Urban Planner.

Staff Note: In accordance with section 11-506(c) of the zoning ordinance, construction or operation shall be commenced and diligently and substantially pursued within 18 months of the date of granting of a special use permit by City Council or the special use permit shall become void.

#### IV. CITY DEPARTMENT COMMENTS

Legend: C - code requirement R - recommendation S - suggestion F - finding

#### <u>Transportation</u> & <u>Environmental Services</u>:

- R-1 A grading plan showing all improvements and alterations to the site must be approved by T&ES prior to issuance of a building permit. (T&ES)
- R-2 Applicant shall be responsible for repairs to the adjacent city right-of-way if damaged during construction activity. (T&ES)
- R-3 An erosion and sediment control plan must be approved by T&ES prior to any land disturbing activity greater than 2500 square feet. An erosion and sediment control bond shall be posted prior to release of the grading plan. (T&ES)
- R-5 If construction of the residential unit(s) result in land disturbing activity in excess of 2500 square feet, the applicant is required to comply with the provisions of Article XIII of the City's Zoning Ordinance for stormwater quality control. (T&ES)
- R-6 No permanent structure may be constructed over any existing private and/or public utility easements. It is the responsibility of the applicant to identify any and all existing easements on the plan. (T&ES)
- R-7 All improvements to the city right-of-way such as curbing, sidewalk, driveway aprons, etc. must be city standard design. (T&ES)
- C-1 Roof, surface and sub-surface drains be connected to the public storm sewer system, if available, by continuous underground pipe. Where storm sewer is not available applicant must provide a design to mitigate impact of stormwater drainage onto adjacent properties and to the satisfaction of the Director of Transportation & Environmental Services. (Sec.8-1-22)
- C-2 All secondary utilities serving this site shall be placed underground. (Sec. 5-3-3)
- C-3 Pay sanitary sewer tap fee prior to release of Grading Plan. (Sec. 5-6-25)
- C-4 Any work within the right-of-way requires a separate permit from T&ES. (Sec. 5-3-61)
- C-5 The applicant shall comply with the City of Alexandria's Noise Control Code, Title 11, Chapter 5, which sets the maximum permissible noise level as measured at the property line.

#### Code Enforcement:

- C-1 Prior to the issuance of a demolition permit or land disturbance permit, a rodent abatement plan shall be submitted to Code Enforcement that will outline the steps that will taken to prevent the spread of rodents from the construction site to the surrounding community and sewers.
- C-2 A soils report must be submitted with the building permit application.
- C-3 Permission from adjacent property owners is required if access to the adjacent properties is required to complete the proposed construction. Otherwise, a plan shall be submitted to demonstrate the construction techniques utilized to keep construction solely on the referenced property.
- C-4 The proposed construction shall conform to the requirements of the Virginia Uniform Statewide Building Code.
- C-5 The modular home shall bear a seal showing compliance with the Virginia Industrialized Building Code.
- C-6 A building permit is required for the proposed work. Submit Five sets of drawings with the permit application.

#### Health Department:

F-1 No Comment

#### Parks and Recreation:

- C-1 Per section 7-2307 of the Zoning Ordinance, for any construction that requires a grading plan, the applicant must provide a minimum 25 percent canopy cover from existing or planted trees. (P&Z, RP&CA)
- C-2 Property owner shall control weeds along public sidewalks, curb lines and within tree wells which are within 12 feet of the owners front property line. (City Ord. No. 2698, 6/12/82, Sec. 2; Ord. No. 2878, 11/12/83, Sec. 1)

#### Police Department:

F-1 The Police Department has no comments or objections of the construction on a substandard lot.



## **APPLICATION**

## **SPECIAL USE PERMIT**

# SPECIAL USE PERMIT # 3009-0071

| PROPERTY LOCATION:   | 107   | STEWART  | Avenue  |
|--|---|--|---|
| APPLICANT:   | atot 05 c   |  | _zone: <u>R-2-5</u>   |
| Address: \ \0.7 \S   | tewart Ave  | Alexandi   | ria, VA   |
| PROPOSED USE:  | SINGLE FOR  | in 4) MERI   | Wb  |
| THE UNDERSIGNED, hereby a Section 4-11-500 of the 1992 Zoning (  |   |  | e with the provisions of Article XI,  |
| [V]THE UNDERSIGNED, having of City of Alexandria staff and Commiss connected with the application.  [V]THE UNDERSIGNED, having of City of Alexandria to post placard notion.   | ion Members to visit, in:  / obtained permission from   | spect, and photograph<br>m the property owner,   | the building premises, land etc., hereby grants permission to the   |
| Section 4-1404(D)(7) of the 1992 Zonic [ITHE UNDERSIGNED, hereby a surveys, drawings, etc., required to be knowledge and belief. The applicant in support of this application and any this application will be binding on the biriding or illustrative of general plant 11-207(A)(10), of the 1992 Zoning Ordina in the control of the control o | attests that all of the interpretate attests that all of the application is hereby notified that a specific oral representation applicant unless those mand intentions, subject | formation herein provi<br>icant are true, correct<br>ny written materials, c<br>ations made to the Din<br>naterials or representa<br>t to substantial revision | ded and specifically including all and accurate to the best of their lrawings or illustrations submitted rector of Planning and Zoning on tions are clearly stated to be non- |
| Print Name of Applicant or Agent   | <i>UB</i>   | Wut  | Cudan 10/19/09  |
| Mailing/Street Address   | 0187  | Telephone #  | 92 540-341-8756<br>Fax#<br>@concost. NEI  |
| <u> </u>   | Code  |  | nail address  |
| ACTION-PLANNING COMMIS ACTION-CITY COUNCIL:  | SION:   | DA   | Τ <b>Ε</b> , (Τ <b>Ε</b> ;  |

| SUP# | JUCK | 1-007 |   |
|------|------|-------|---|
|      |      | _     | • |

| PROPERTY OWNER'S AUTHORIZATION  |
|---|
| As the property owner of 107 STEWART AVELUE, I hereby   |
| grant the applicant authorization to apply for the  |
| described in this application.  |
| Name: May Quigley Phone   |
| Address: 107 Stewart Ave. Email:  |
| Signature: May 1 (Coursey Date: 10/09/09  |
| 1. Floor Plan and Plot Plan. As a part of this application, the applicant is required to submit a floor plan and plot or site plan with the parking layout of the proposed use. The SUP application checklist lists the requirements of the floor and site plans. The Planning Director may waive requirements for plan submission upon receipt of a written request which adequately justifies a waiver.  Required floor plan and plot/site plan attached. |
| [ ] Requesting a waiver. See attached written request.  |
| The applicant is the (check one):  [ ] Owner [ ] Contract Purchaser [ ] Lessee or [ Other: Courrouse of the subject property.   |
| State the name, address and percent of ownership of any person or entity owning on interest in the applicant or owner, unless the entity is a corporation or partnership, in which case identify each owner of more than ten percent.   |
| AM  |
|   |
|   |
|   |

SUP #\_ 2009 - CO7

If property owner or applicant is being represented by an authorized agent such as an attorney, realtor, or other person for which there is some form of compensation, does this agent or the business in which the agent is employed have a business license to operate in the City of Alexandria, Virginia?

[ ] Yes. Provide proof of current City business license

[ No. The agent shall obtain a business license prior to filing application, if required by the City Code.

#### **NARRATIVE DESCRIPTION**

SEE ATTACHED LETTER

City Of Alexandria
Department of Planning and Zoning Planning
301 King Street
Alexandria Virginia, 22314
Re: Narrative Description - 107 Stewart Avenue
October 19, 2009

#### To Whom it may Concern:

On behalf of May & Dan Quigley the owners of the home located at 107 Stewart Avenue, Alexandria Virginia I am William R. Cordova (agent) and I would like to submit a request for a Special Use Permit For the aforementioned property. We are applying for this Special Use Permit (SUP) because the lot has been designated a sub-standard lot and as such carries ordinances for demolition and new building that we were unaware of at the time we applied for a new building permit. We contracted the professional engineering firm of R.C. Fields to conduct all the necessary surveys to provide and submit a grading plan to the City for the issuance of a building permit that would allow us to demolish the existing home and replace it with a new North American Housing Corporation manufactured modular home. R. C. Fields has worked with the City of Alexandria over the previous four months to address the criterion for the grading plan including, but not limited to, porch and roof surveys of the entire block for front porch step height requirements and house roof height requirements as well as the house and front porch footprint boundary line setback requirements. The new house and porch satisfies all of those requirements. The owners were not informed during the grading plan formation that this lot was a sub-standard lot and different criterion applied to the building process. Consequently the house was placed in production and built at North American Housing as there appeared to be no impediments to placing the new house on the lot. We were informed after the house was built that this lot is classified sub-standard and the restrictions for building on a sub-standard lot are substantially different from those on a normal business lot.

This designation of sub-standard lot places a serious hardship on the owners as the house has already been built and is awaiting delivery to the site once the demolition permit and building permit have been issued. The financial burden to the owners will be severe in the extreme if this home cannot be used.

We are submitting a letter signed by the immediate and most affected neighbors that shows they approve of the project as well as a before and projected after picture of the lot with the current house shown. We believe the pictures will show that the new home will fit in with the current dwellings in the neighborhood and that the project will be an asset to the community and will not be contrary to the public interest.

52P2009-0071

We thank you in advance for your kind attention to this matter and hope for a timely resolution of this request. If you require any further information or need to contact us for questions please contact William R. Cordova at (703) 887-9292.

Sincerely,

William R. Cordova, III

SUP # 2009-0071

#### **USE CHARACTERISTICS**

| The p         | proposed special use permit request is for   | (check one):  |
|---------------|--|---|
|               | new use requiring a special use permit,  |   |
|               | n expansion or change to an existing use   |   |
|               | n expansion or change to an existing use   |   |
| [] ot         | ther. Please describe:   |   |
| Pleas         | se describe the capacity of the proposed (   | use:  |
| A.            | How many patrons, clients, pupils and  | - · · · · · · · · · · · · · · · · · · ·                                   |
|               | Specify time period (i.e., day, hour, or   | sniπ).  |
|               | NA   |   |
|               |  |   |
| В.            | How many employees, staff and other Specify time period (i.e., day, hour, or       |   |
|               | Specify time period (i.e., day, notif, or  | Simt).  |
|               | NA   |   |
|               |  |   |
|               |  |   |
|               |  |   |
| Pleas         | se describe the proposed hours and days  | of operation of the proposed use:   |
|               |  |   |
| Pleas<br>Day: |  | Hours:  |
|               |  |   |
|               |  | Hours:  |
| Day:          | <u>a/u</u>   | Hours:  |
| Day:          |  | Hours:  |
| Day:          | N/B  se describe any potential noise emanating                                     | Hours:  |
| Day:          | N/B  se describe any potential noise emanating                                     | Hours:  from the proposed use.  from all mechanical equipment and patrons |
| Day:          | N/B  se describe any potential noise emanating                                     | Hours:  |
| Day:          | N/B  se describe any potential noise emanating                                     | Hours:  from the proposed use.  from all mechanical equipment and patrons |
| Day:          | N/B  se describe any potential noise emanating                                     | Hours:  from the proposed use.  from all mechanical equipment and patrons |
| Day:          | se describe any potential noise emanating  Describe the noise levels anticipated f | Hours:  from the proposed use.  from all mechanical equipment and patrons |
| Day:          | se describe any potential noise emanating  Describe the noise levels anticipated f | Hours:  from the proposed use.  from all mechanical equipment and patrons |
| Day:          | se describe any potential noise emanating  Describe the noise levels anticipated f | Hours:  from the proposed use.  from all mechanical equipment and patrons |

| SUP # .2009 - CO7 | _ |
|-------------------|---|
|-------------------|---|

| _      |   |
|--------|---|
|        | e provide information regarding trash and litter generated by the use.                                      |
| A.     | What type of trash and garbage will be generated by the use? (i.e. office paper, for wrappers)              |
|        | House Houd  |
| В.     | How much trash and garbage will be generated by the use? (i.e. # of bags or pour day or per week)           |
|        | NA  |
| C.     | How often will trash be collected?  |
| <br>D. | How will you prevent littering on the property, streets and nearby properties?                              |
|        | N/B   |
|        | nny hazardous materials, as defined by the state or federal government, be handled, sometimes are property? |
| []Y    | es. [ No.   |

| _       |             |
|---------|-------------|
| CI ID # | 2009.007    |
| SUP#_   | 11001 - COI |
|         |             |
|         |             |

| 11. |          | Will any organic compounds, for example paint, ink, lacquer thinner, or cleaning or degreasing solvent, be handled, stored, or generated on the property?    |  |  |  |
|-----|----------|--|--|--|--|
|     | [ ] Ye:  | s. [v] No.   |  |  |  |
|     | If yes,  | provide the name, monthly quantity, and specific disposal method below:  |  |  |  |
|     |          |  |  |  |  |
| 12. | What n   | nethods are proposed to ensure the safety of nearby residents, employees and patrons?  |  |  |  |
|     |          | NIA  |  |  |  |
|     |          |  |  |  |  |
| ALC | <br>ОНОL | SALES  |  |  |  |
| 13. | A.       | Will the proposed use include the sale of beer, wine, or mixed drinks?   |  |  |  |
|     |          | [] Yes No  |  |  |  |
|     |          | If yes, describe existing (if applicable) and proposed alcohol sales below, including if the ABC license will include on-premises and/or off-premises sales. |  |  |  |
|     |          | <del></del>  |  |  |  |
|     |          |  |  |  |  |
|     |          |  |  |  |  |

SUP # 2009-0071

#### **PARKING AND ACCESS REQUIREMENTS**

| 14.              | A.        | How many pa                        | arking spaces of each type are provided for  | the proposed use:  |
|------------------|-----------|------------------------------------|--|--|
|                  |           | 2                                  | Standard spaces  |  |
|                  |           |                                    | Compact spaces   |  |
|                  |           |                                    | Handicapped accessible spaces.   |  |
|                  |           |                                    | Other.   |  |
|                  |           |                                    | _  |  |
|                  | Requ      | ired number of spa                 | Planning and Zoning Staff Only ces for use per Zoning Ordinance Section 8-200A   |  |
|                  | Does      | the application me                 | eet the requirement? [ ] Yes [ ] No  |  |
|                  | В.        | on-site                            | uired parking located? (check one)   |  |
|                  |           | [] off-site                        |  |  |
|                  |           | If the require                     | d parking will be located off-site, where will   | it be located?   |
|                  |           |                                    |  |  |
| may <sub> </sub> | orovide o | off-site parking<br>nd zoned for c | Section 8-200 (C) of the Zoning Ordinance within 500 feet of the proposed use, proposed or industrial uses. All other use may be provided within 300 feet of the use | ovided that the off-site parking is<br>ses must provide parking on-site, |
|                  | C.        |                                    | in the required parking is requested, pursung Ordinance, complete the PARKING ON.  |  |
|                  |           | [ ] Parking                        | reduction requested; see attached supp   | lemental form  |
| 15.              | Please    | e provide inform                   | nation regarding loading and unloading faci  | lities for the use:  |
|                  | A.        | How many lo                        | pading spaces are available for the use?   | NA   |
|                  |           | quired number of                   | Planning and Zoning Staff Only loading spaces for use per Zoning Ordinance Section   | <b>8</b> -200  |

| SUP#_ | 2000 | 1-00 | 71 |
|-------|------|------|----|
| _     | _    |      |    |

|      | B.   | Where are off-street loading facilities located?   | NA               |                   |  |  |  |  |
|------|--|--|------------------|-------------------|--|--|--|--|
|      | C.   | C. During what hours of the day do you expect loading/unloading operations to occur? $N/A$   |                  |                   |  |  |  |  |
|      | D.   | How frequently are loading/unloading operations experate as appropriate?   | ·                | er day or per wee |  |  |  |  |
|      |  | N/A  |                  |                   |  |  |  |  |
| 16.  | Is street access to the subject property adequate or are any street improvements, such as a turning lane, necessary to minimize impacts on traffic flow? |  |                  |                   |  |  |  |  |
| SITE | СНА  | RACTERISTICS   |                  |                   |  |  |  |  |
| 17.  | Will th  | e proposed uses be located in an existing building?  | [] Yes           | M No              |  |  |  |  |
|      | Do yo  | u propose to construct an addition to the building?  | [] Yes           | [] No             |  |  |  |  |
|      | How is   | arge will the addition be? 1690 square feet. He  | ous<br>out forch | 7 6'h24'          |  |  |  |  |
| 18.  | What   | will the total area occupied by the proposed use be?   |                  |                   |  |  |  |  |
|      |  | 2_sq. ft. (existing) + <u>1834</u> sq. ft. (addition if any)   | = 1831 sq.       | ft. (total)       |  |  |  |  |
| 19.  | []as<br>[]ah<br>[]aw<br>[]as<br>[]an   | roposed use is located in: (check one) stand alone building nouse located in a residential zone varehouse shopping center. Please provide name of the center: office building. Please provide name of the building: ner. Please describe: Residential zone |                  |                   |  |  |  |  |



# North American Housing Corp.

CORPORATE HEADQUARTERS 5724 INDUSTRY LANE FREDERICK, MD 21704 301-694-9100

> WAKEFIELD 29-17384

> > FOR

BULL RUN BUILDERS, LLC 6/1/09

d d



#### VA STATE CODES

INTERNATIONAL RESIDENTIAL CODE WITH VA **AMENDMENTS** 

INTERNATIONAL ENERGY CONSERVATION CODE 2005 NATIONAL ELECTRICAL CODE WITH VA AMENDMENTS

#### DESIGN CRITERIA

CLASSIFICATION

CONSTRUCTION TYPE

VB, Unprotected Wood Frame

EXPOSURE CATEGORY SEISMIC CATEGORY GROUND SNOW LOAD ROOF LIVE LOAD ROOF DEAD LOAD CEILING DEAD LOAD FLOOR LIVE LOAD FLOOR DEAD LOAD WIND LOAD

40 psf 40 psf 10 psf 5 per 40 pst/30 pst 10 per 90 mph (3 Sec. Gust)

DOOR & WINDOW INFILTRATION @ 25 MPH WIND

0.5 cfm/tf of Crack 1.0 cfm/sf of Door

THERMOSTAT CONTROL

45°F to 85°F at 80°F

**ELECTRICAL RATING** 

200-AMP MAIN

INSTALLED R-VALUES

ROOF: FLOOR:

R-13 & R-19 w/ 3/4" FQAM

R-19 (BY BUILDER)

#### **INDEX**

- **COVER SHEET**
- NOTES
- **ELEVATIONS** FIRST FLOOR PLAN
- SECOND FLOOR PLAN
- FOUNDATION PLAN **CROSS SECTION**

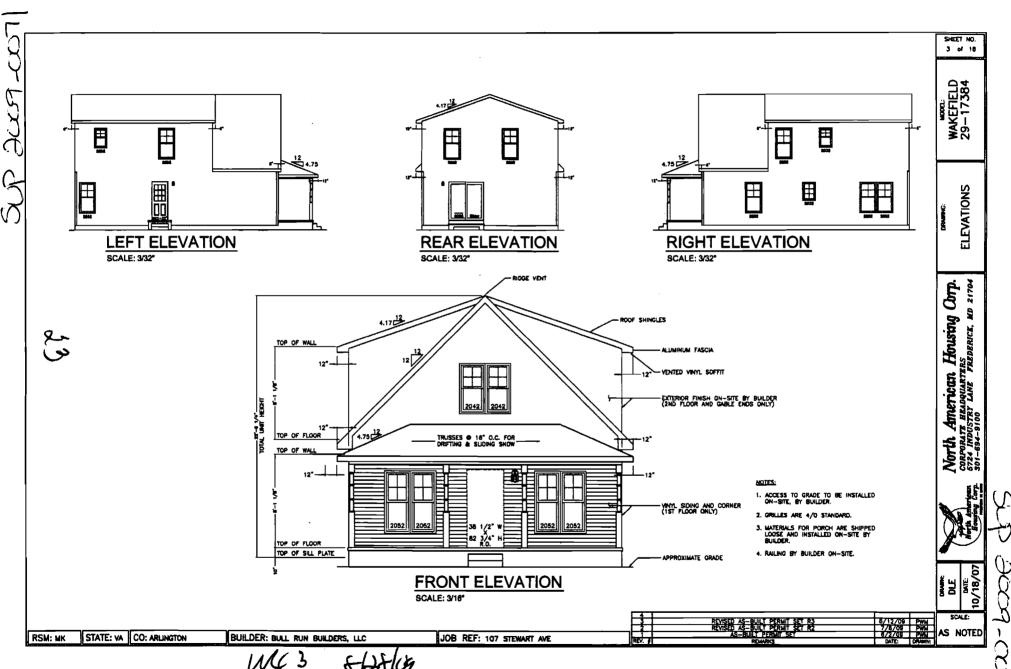
- CROSS SECTION
  FIRST FLOOR ELECTRICAL PLAN
  SECOND FLOOR ELECTRICAL PLAN
- ELECTRICAL SCHEDULE
- FIRST FLOOR PLUMBING PLAN SECOND FLOOR PLUMBING PLAN
- PLUMBING RISER SCHEMATICS
- FIRST FLOOR WIND BRACING

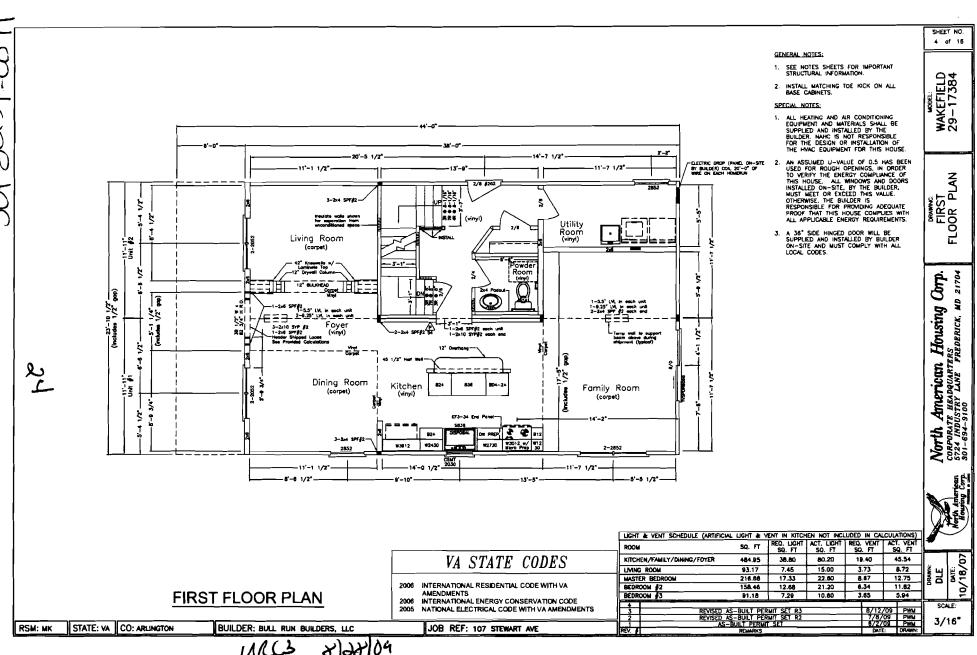
SECOND FLOOR WIND BRACING

JOB REFERENCE: 107 STEWART AVE

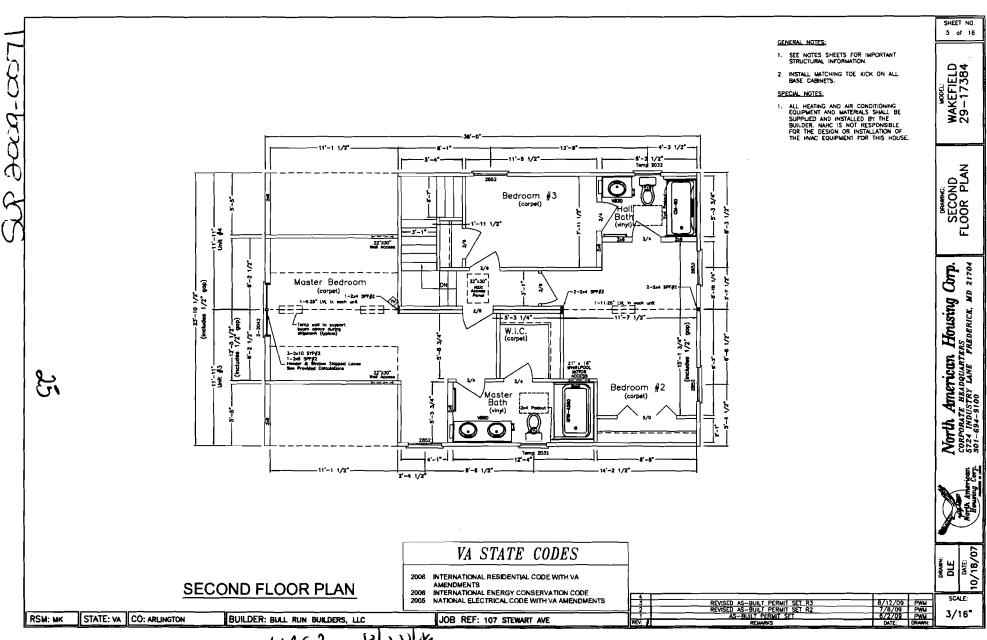
**COUNTY: ARLINGTON** 

IN STATE: VA

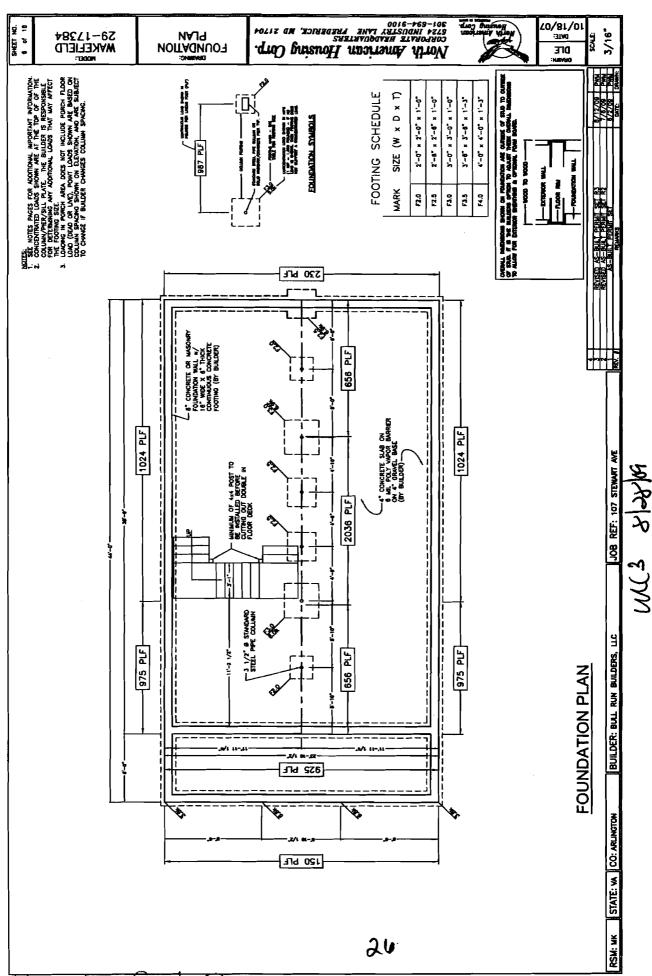




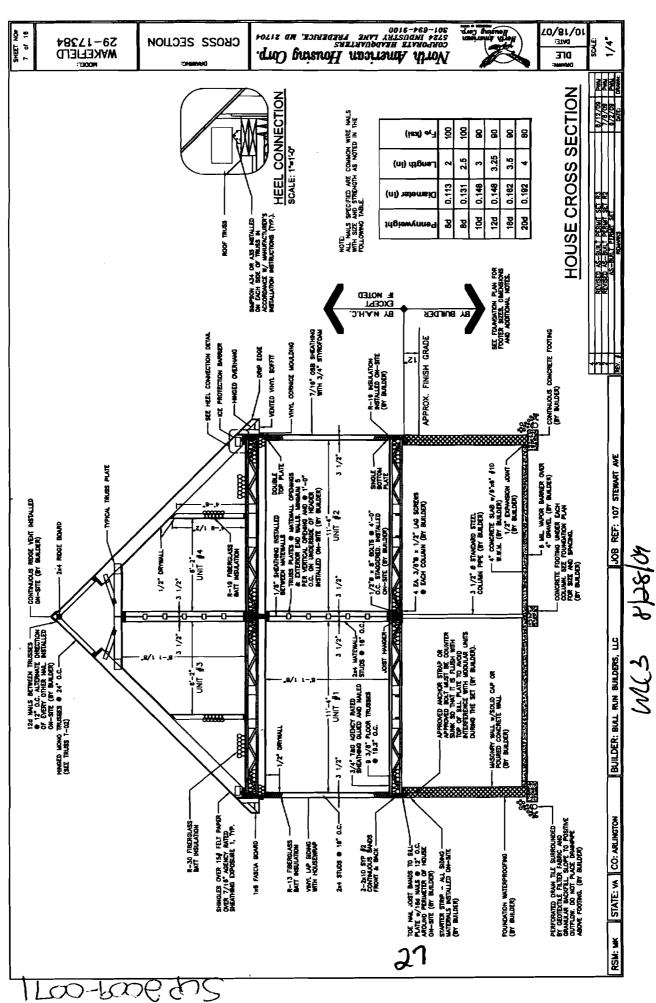
४) अर्थ । ४५



WC3 8/28/04



LOO-GOP 305



SIP DOOP-COT



October 18, 2009

To Whom It May Concern:

We, the neighbors of 107 Stewart Avenue, have reviewed the plans of the home the Quigley's intend to put on their lot. We find that the bulk, height, and design of the proposed home will continue to maintain the integrity, character, and charm of our neighborhood.

| Mart 10ch   | 10/18/2009       |
|---|------------------|
| Homeowner 105 Stewart Ave   | Date             |
| Jan Jeffery & Stack Shippell<br>Homeowner 109 Stewart Ave   | Date             |
| ALEXANDER M. EVANS + STACEY K. LUCK  Alexander M. EVANS + STACEY K. LUCK  Homeowner 106 Stewart Ave | 10/18/09<br>Date |
| Homeowner 108 Stewart Ave  Boxbox A Briss to  | Date             |







(idailettab)

# 107 Stewart Ave

SUP #2009-0071

LLI

رے 

# Photos of the proposed house for 107 Stewart Ave

Included are three dimensional drawings for the proposed dwelling to be located at 107 Stewart Ave. The photos compare the existing house with the new one. They also show how the new house will look compared to its neighbors.

Considering the suggestions of Planning and Zoning, we have replicated the porch of the original house. On the left side of the house we have added another window, aligned the first and second floor windows, and evenly spaced the windows on the bottom floor to match the existing building. On the right side of the house we have doubled up the window towards the front and have evenly spaced the windows.

Items we feel make the house fit in with the neighborhood:

- -Craftsman style mahogany front door
- -Grills located on only the upper sashes of the windows
- -Wide trim on the windows and doors
- -Maintaining the original porch
- -Cedar Shake style siding on the second floor
- -Front of the house gives the look of a one and half story dwelling
- -Rectangular instead of spindled railings
- -Evenly spaced windows





Front View





Front: Proposed vs Current







Left: Proposed vs Current












Right: Proposed vs Current





109 and 107 Stewart Ave: Current vs Proposed





105 and 107 Stewart Ave: Current vs Proposed








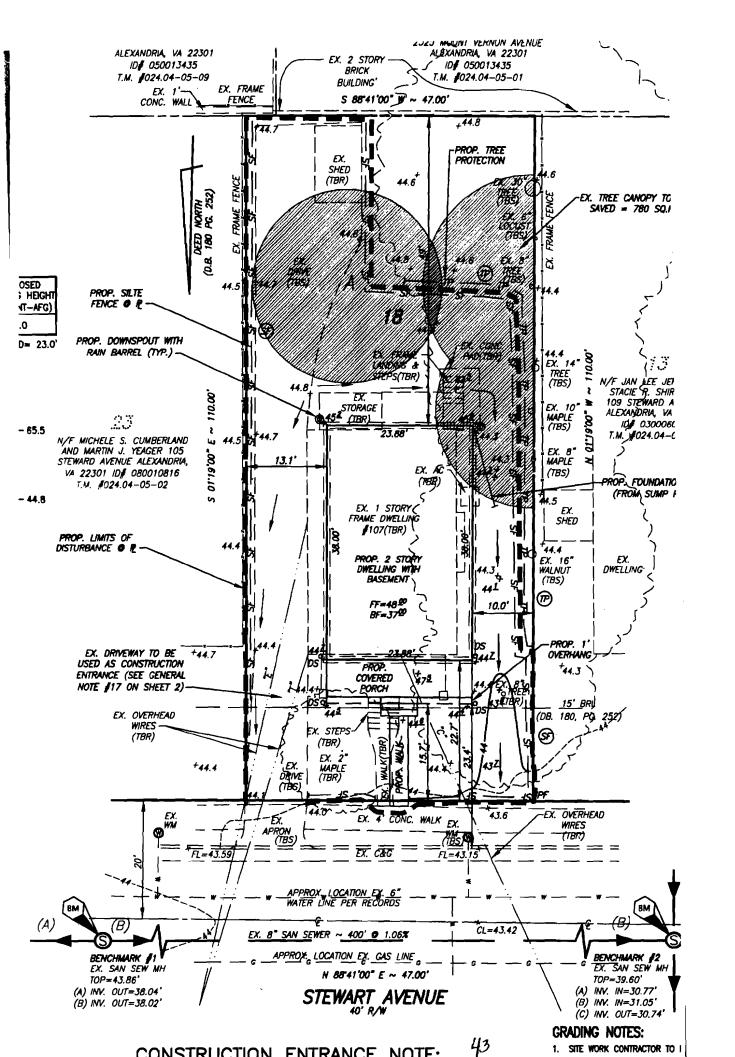


105, 107, and 109 Stewart Ave: Proposed











# APPLICATION SPECIAL USE PERMIT

### SPECIAL USE PERMIT # 2009-0071

| PROPERTY LOCATION:  | 107                   | STEWART                   | Avenue                       |               |  |  |  |
|---|-----------------------|---------------------------|------------------------------|---------------|--|--|--|
| APPLICANT:  | lot 05 0<br>el Quiglé |                           | ZONE: R-2-                   | 5_            |  |  |  |
|   |                       | Alexande                  |                              |               |  |  |  |
| PROPOSED USE:   | now ton               | IL DUETT                  | Wb                           |               |  |  |  |
| [ITHE UNDERSIGNED, hereby applied Section 4-11-500 of the 1992 Zoning Ordinal Control Ordinal Control of the 1992 Zoning Ordinal Control Ordinal Control of the 1992 Zoning Ordinal Control |                       |                           | with the provisions of       | f Article XI, |  |  |  |
| [/]THE UNDERSIGNED, having obtained permission from the property owner, hereby grants permission to the City of Alexandria staff and Commission Members to visit, inspect, and photograph the building premises, land etc., connected with the application.   |                       |                           |                              |               |  |  |  |
| THE UNDERSIGNED, having obtained permission from the property owner, hereby grants permission to the City of Alexandria to post placard notice on the property for which this application is requested, pursuant to Article IV, Section 4-1404(D)(7) of the 1992 Zoning Ordinance of the City of Alexandria, Virginia.  |                       |                           |                              |               |  |  |  |
| [V]THE UNDERSIGNED, hereby attests that all of the information herein provided and specifically including all surveys, drawings, etc., required to be furnished by the applicant are true, correct and accurate to the best of their knowledge and belief. The applicant is hereby notified that any written materials, drawings or illustrations submitted in support of this application and any specific oral representations made to the Director of Planning and Zoning on this application will be binding on the applicant unless those materials or representations are clearly stated to be non-binding or illustrative of general plans and intentions, subject to substantial revision, pursuant to Article XI, Section 11-207(A)(10), of the 1992 Zoning Ordinance of the City of Alexandria, Virginia.   |                       |                           |                              |               |  |  |  |
| William R CORDOUS Print Name of Applicant of Agent  |                       | West                      | Oldon 1                      | oliaba        |  |  |  |
| Mailing/Street Address  | 0                     | 703~887-92<br>Telephone # | 92 540-341-<br>Fax#          | .8756         |  |  |  |
| City and State Zip Coo  | <del></del>           |                           | © COMCAST. A<br>nail address | JET .         |  |  |  |
| Pecconnended approximation-planning commission action-city council:  CC approved the PC re  | N:                    | DA                        | re: 3/2/10<br>re: 3/13/10    |               |  |  |  |