EXHICIT NO.

 $17-11 \ q$

City of Alexandria, Virginia

MEMORANDUM

DATE: SEPTEMBER 6, 2011

TO:THE HONORABLE MAYOR AND MEMBERS OF CITY COUNCILFROM:BRUCE JOHNSON, ACTING CITY MANAGER

SUBJECT CONSIDERATION OF RECOMMENDATIONS ON HIGH CAPACITY TRANSIT CORRIDOR C IN THE VAN DORN/BEAUREGUARD AREA

ISSUE: Consideration of recommendations on the High Capacity Transit Corridor C (Van Dorn/Beauregard) from the High Capacity Transit Corridor Work Group (CWG) (Attachment A).

RECOMMENDATION: That City Council:

- 1. Receive this report, as well as forthcoming input from the Planning Commission and Transportation Commission on the recommendations for Transitway Corridor C in the Van Dorn/Beauregard area;
- 2. Hold a public hearing on September 17, 2011; and
- 3. After the public hearing, adopt the recommendations of the Corridor Working Group in regard to Corridor C and direct staff to proceed as outlined in this report.

DISCUSSION: The City's 2008 Transportation Master Plan and the City Council's Adopted 2010 Strategic Plan identify high capacity transitways within the City as high priority projects. The Transportation Master Plan identifies a network of High Capacity Transitways in three of Alexandria's most important travel corridors. These transitways, when implemented, will allow frequent and reliable transit service to existing and future development areas and to local and regional transit hubs. These transitways (which represent the corridors served and not necessarily the actual transitway alignment) are shown in Attachment B and include:

- Corridor A: Route 1/Washington Street
- Corridor B: Duke Street/Eisenhower Avenue
- Corridor C: Van Dorn/Beauregard

The transitways are part of a larger regional system of high capacity transit between major activity centers, transit facilities, high density mixed use areas and employment centers. All

three of the transitways being planned for in Alexandria provide connectivity to major activity areas within Alexandria, and connectivity to regional destinations such as the Pentagon, Shirlington, as well as destinations in Fairfax County.

The City is currently analyzing the feasibility and steps needed for the implementation of the three transitways as part of the Transitway Corridor Feasibility Study. The first phase of the analysis has focused on Corridor C, due to the completion and opening of the BRAC-133 facility, the related Beauregard Corridor land use planning effort that is currently underway, and the desired redevelopment of the Landmark Mall site. The transit options and recommendations for Corridor C have provided the basis for the land use discussions as part of the Beauregard Corridor Small Area Plan. The Transitway Corridor Feasibility Study (Study) is anticipated to be complete by early 2012. Due to the size and complexity of the planning effort, there is much coordination required for this project. City staff is coordinating with Arlington and Fairfax Counties. It is critical that these efforts stay on schedule to ensure optimal coordination between planning efforts and to ensure that adequate transportation infrastructure is in place to support all phases of development.

The Study includes the following:

- Development of concepts to provide enhanced transit services
- Evaluation of different transit mode technologies (bus, enhanced bus, bus rapid transit, and streetcar)
- Evaluation of alternatives for transit operations considering median and side running configurations
- Evaluation of the trade-offs between mixed traffic and dedicated lane facilities
- Identification of overall corridor implementation action plans to inform and guide future study and engineering efforts for each corridor
- Coordination with environmental permitting agencies to discuss the likely scope of future environmental documentation to be required based on the type of funding to be sought
- Coordination with adjacent localities and regional agencies
- Review of financial feasibility of alternatives

Analysis for Corridor C has included a review of existing conditions, an assessment of corridor needs, development of alternatives and screening criteria, and analysis of the alternatives using screening criteria. A significant amount of coordination has occurred with the Beauregard Corridor planning process, including ensuring that the corridor can accommodate the various transitway options.

Seven initial alternatives were developed and reviewed with the CWG. The initial screening analysis resulted in four remaining alternatives for more detailed screening. These four alternatives are described in Attachment C (Draft Selection of Preferred Alternative for Transitway Corridor C, dated May 12, 2011). The four alternatives included:

- Alternative B: Rapid Bus in mixed flow connecting to the Pentagon and Shirlington (Baseline Alternative)
- Alternative D: Bus Rapid Transit connecting to the Pentagon and Shirlington

- Alternative E: Bus Rapid Transit connecting to the Pentagon and Streetcar in mixed traffic connecting to Beauregard Town Center
- Alternative G: Streetcar in Dedicated Lanes connecting to Columbia Pike

Screening criteria included four broad categories including 1) effectiveness; 2) impacts; 3) cost effectiveness; and 4) financial feasibility. The screening criteria are further described in a technical memorandum (Attachment C). After the completion of the detailed screening, staff worked with the consultant to develop a recommendation for Corridor C, based on the screening evaluation, and input from the CWG, staff and the public. A summary of public comments is included in Attachment D.

The technical memorandum, dated May 12, 2011, was prepared by the consultant and recommended a preliminary preferred alternative and phasing strategy for CWG consideration. The CWG recommendation was that Alternative D (Bus Rapid Transit connecting to the Pentagon/Pentagon City and Shirlington) be the preferred alternative for implementation of transit in dedicated lanes in Corridor C. The CWG also recommended that Alternative D should be constructed in a manner that does not preclude future implementation of streetcar in the corridor.

High Capacity Transit Corridor Work Group

Given the Citywide importance of implementing the Transportation Master Plan and to ensure an open and transparent process, a work group was created to provide input to such issues as route alignments, cross-sections, methods of operation, type of vehicles, land use considerations, ridership, and financial implications. The group, known as the High Capacity Transit Corridor Work Group (CWG), includes: two members of City Council, one representative from the Planning Commission, one representative of the Transportation Commission, one representative of the Budget and Fiscal Affairs Advisory Commission, one representative of the Chamber of Commerce, two residents appointed by the Federation of Civic Associations, and one resident with transit planning expertise.

The CWG held a total of six public meetings related to Corridor C since the project began in the summer of 2010. An opportunity for public comment was provided at all meetings, and staff has received public comments through other efforts as well, including via the project webpage, e-mails and letters. All public comments related to Corridor C provided to date have been forwarded to the CWG and a summary of the public comments are attached as part of this memorandum (Attachment D).

Based on the analysis described above, at their May 19, 2011, meeting, the CWG recommended that the City move forward with Alternative D in dedicated lanes and that the transit way be designed in a manner not to preclude future conversion to streetcar. It should be noted that dedicated lanes means implementing dedicated lanes where and when feasible. The following motion was made and approved by the CWG:

"Alternative D is the preferred alternative for phased implementation of transit in dedicated lanes in Corridor C until such time as Alternative G becomes feasible and can be implemented. This course of action is consistent with the Council's

recent decision to provide dedicated lane transit along the segment of Corridor A that is north of Braddock Road. Evaluation and analysis will continue of Alternative D in preparation for future implementation of Alternative G. Construction of transit in Corridor C shall be the first priority of Alexandria's transportation projects. Each subsequent corridor shall be evaluated separately regarding the need to acquire additional right-of-way for dedicated lanes as discussed in the Transportation Master Plan."

Land Use Planning

<u>Beauregard Corridor</u>: Transportation is one of the primary issues being discussed as part of the ongoing community planning process in the Beauregard Corridor. Thus far, there have been a series of City-sponsored community meetings, eight Beauregard Community Stakeholder Group (BCSG) meetings and eight meetings held by the developers in the corridor. Several of these meetings have included presentations and discussions related to transportation and transit within the corridor.

As part of the process regarding potential land use and/or zoning changes, the transitway has been discussed, including the possible dedication of right-of-way by developers. The developers discussing potential redevelopment have property frontage for a significant portion of the proposed transit corridor. Therefore, a recommendation of future Master Plans would be the dedication of right-of-way to accommodate the transitway. This approach is similar to the approach the City took in the recently approved plans for Potomac Yard, North Potomac Yard, and Landmark/Van Dorn.

Accommodating transit and land use planning is consistent with the City's Strategic Plan Goal #3 of providing "a multimodal transportation network that supports sustainable land use and provides internal mobility and regional connectivity for Alexandrians."

Beauregard Street is currently designed as a suburban arterial roadway which lacks adequate accommodation for multiple modes of transportation. Full implementation of the City's Complete Streets policy would require the widening of streets like Beauregard in order to adequately accommodate transit, pedestrians and bicyclists. The proposed transitway itself results in the widening of Beauregard and the loss of existing trees within the median and along one or both sides of the street. Regardless of whether the street is widened to accommodate transit within existing lanes or new dedicated lanes, the existing median and roadway character will be altered as the existing median and side trees will be lost to accommodate the Complete Streets goals. Both T&ES and P&Z staff believe that although there are some downsides, the widening of Beauregard Street is an opportunity, as a significant amount of new landscaping, street trees, bicycle facilities, along with wider sidewalks, transit stations and accompanying street furniture will create an attractive new multi-modal boulevard. This boulevard will accommodate all users, use green technology and complement the character of the neighborhood. Some of these enhanced improvements are desired to be included as potential development contributions in conjunction with the Beauregard Corridor Plan.

A challenge with providing dedicated transit lanes is that they require additional width to the street, unless existing travel lanes are removed to accommodate the transitway. The removal of

an existing travel lane was analyzed and discussed as part of the feasibility analysis. However, a majority of the CWG and many community members felt that adding new dedicated lanes would be necessary in the Beauregard/Van Dorn corridor, due to the significant congestion that would result in the taking away of existing travel lanes.

Landmark/Van Dorn Plan: The Landmark/Van Dorn Plan includes a number of transit recommendations and depends on the provision of high-capacity transit service to support the full build-out of the proposed development. The plan was intended to be consistent with and support implementation of the transitway corridors approved in the City's Transportation Master Plan.

The Landmark/Van Dorn Plan accommodates dedicated transit lanes in Corridor C along Van Dorn Street from Landmark Mall to the Van Dorn Metro Station, and provides for dedicated lanes in the Duke Street Corridor (Corridor B) within the planning area.

Process

Generally, significant planned capital road and transit improvements within the City are included in a Master Plan when approved by the Planning Commission and City Council. Examples include the Route 1 Bridge and the potential new Potomac Yard Metrorail station.

In this case, the general alignment of the Corridor C transitway was approved as part of the 2008 adopted Transportation Master Plan and is a Citywide transportation facility with Citywide transportation and land use implications. Given the importance of these transit facilities and their broad citywide benefit, staff is recommending a phased implementation strategy for each of the three transitway corridors already approved in the Transportation Master Plan, which would consist of the following:

- 1. CWG review and recommendation to City Council on route alignments, crosssections, methods of operation, type of vehicles, land use considerations, ridership, and financial implications.
- 2. Review and input by the Planning Commission, Transportation Commission and approval by the City Council regarding the refined alignment and feasibility for each route.
- 3. After the specific alignments are approved by City Council, transitway elements including landscaping, streetscape and shelters will also require subsequent briefing to, and input from, the Planning Commission and Transportation Commission and then consideration and approval by City Council.

This three-step approach, plus the six public meetings held by the CWG, allows the Planning Commission, Transportation Commission and City Council the opportunity to review each alignment separately from its review of the detailed elements of the transitway. The approach also provides the community and stakeholders the opportunity to review and comment on the proposed transitway during multiple steps of the process given the important Citywide nature of these projects. The Transportation Commission held a public hearing on September 7, 2011, and

the Planning Commission held a public hearing on September 8, 2011, to hear comments and provide input to the Council regarding the CWG recommendation for the Corridor C alignment.

Conclusion

The proposed transitway along Corridor C will be one of the largest (approximately 24,000 linear feet or 4.5 miles one direction within the City limit) transit improvements within the City. The transitway was discussed extensively as part of the 2008 Transportation Master Plan. The Council's Strategic Plan includes an objective to increase transit options for locally oriented trips emphasizing inter-jurisdictional coordination, and specifically an initiative to begin formal planning and engineering for Corridor C. The recommendation by the CWG is a necessary implementation component of the Master Plan. The recommendation would provide a dedicated transitway for high capacity transit along a corridor that has high employment and residential densities, and major redevelopment, especially in the Beauregard and Landmark/Van Dorn areas.

Staff supports the proposed Corridor C transitway because it balances many of the goals of the City and the existing and planned development for this portion of the City. As with all implementation measures, the City often must balance competing objectives, including transit, cost and neighborhood context.

The outcomes of the meetings of the Planning and Transportation Commissions (September 7 and September 8, respectively) will be reported to the City Council.

Next Steps

A City Council public hearing is scheduled for September 17, 2011, where staff will ask Council to adopt the CWG recommendations and authorize staff to proceed to the next stages of implementation. Once a final Council decision is made, the Corridor C implementation plan will be finalized, and the project can proceed to the next phase which will include an Alternatives Analysis/Environmental Assessment. Following the National Environment Protection Act, the project will move into design, right-of-way acquisition and construction.

FISCAL IMPACT: Refined estimates for the transitway construction and operations will be developed during the subsequent phases of design for the transitway. It is anticipated that the Alternatives Analysis required for Corridor C would require \$1 million in funding. Either federal grant funds or City CIP reserved transportation funds will pay for the Alternatives Analysis. The FY 2012-2021 approved City CIP currently includes \$19.5 million in City funds for the construction of Corridor C. The City anticipates that the current redevelopment effort in the Beauregard Corridor will result in dedicated right of way, and significant developer contributions toward a large portion of the capital costs of the project.

The planning level cost estimates range from \$48 million if the alternative selected is Bus Rapid Transit to \$185 million if the alternative selected is streetcar in dedicated lanes. These estimates do not include right of way costs, maintenance facility, rolling stock or ongoing operating costs. At the lower end of the cost estimates, the funding sources likely would be primarily City CIP and developer monies. The high end cost estimates would require substantial federal assistance in addition to City and developer monies. Given the tenuous state of federal transportation funding at this time and the fact that the federal funds for this purpose are competitively awarded, there is a high degree of uncertainty regarding substantial future federal transportation funding.

ATTACHMENTS:

Attachment A: CWG Corridor C Recommendation

Attachment B: City Transitway Initiatives

Attachment C: Draft Selection of Preferred Alternative for Transitway Corridor C (Technical Memorandum dated May 12, 2011)

Attachment D: Summary of Public Comments

STAFF:

Mark Jinks, Deputy City Manager Richard J. Baier, P.E., LEED AP., Director, T&ES Faroll Hamer, Director, P&Z Abi Lerner, P.E., Deputy Director, T&ES Jeff Farner, Deputy Director, P&Z Jim Maslanka, Division Chief, T&ES Steve Sindiong, Principal Transportation Planner, T&ES

Transitway Corridor Feasibility Study Corridor C Transitway – Recommended Operation

Alternative D Bus Rapid Transit in Dedicated Lanes from Van Dorn Metro to Pentagon

Planning-Level Cost Estimate

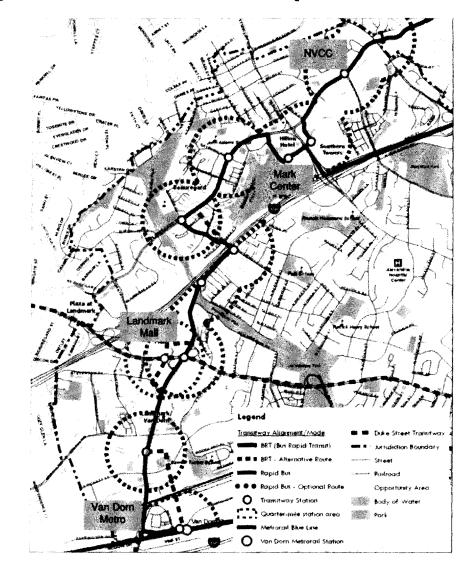
- Capital: \$48 million
- Fleet (25-year): \$20 million
- ROW: \$33 million
- Operating (25-year): \$60 million

Physical Characteristics

- Low-floor BRT vehicles
- Dedicated lanes (~80% to 90% of corridor)
- Off-board fare collection
- Service specific branding and identity
- Substantial transit stations

Operational Characteristics

- Transit signal priority at intersections
- Real-time service information
- 7.5-minute peak period headways
- 15-minute off-peak headways
- 18 hours of service (Monday through Saturday)
- 12 hours of service on Sunday
- 2035 Weekday Ridership estimate of 12,500 to 17,500 riders per day





Transitway Corridor Feasibility Study Corridor C Transitway – Recommended Operation

Alternative G (Long Term) Streetcar in Dedicated Lanes from Van Dorn Metro to Pentagon via Columbia Pike

Planning-Level Cost Estimate

- Capital: \$185 million
- Fleet (25-year): \$29 million
- ROW: \$50 million
- Operating (25-year): \$59 million

Physical Characteristics

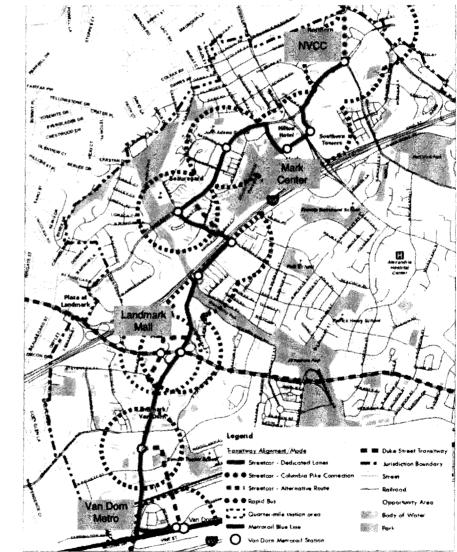
Streetcar vehicles

 \mathcal{O}

- Dedicated lanes (~80% to 90% of corridor)
- Off-board fare collection
- Service specific branding and identity
- Substantial transit stations
- Connection to Columbia Pike Streetcar

Operational Characteristics

- Similar to Alternative D
- 2035 Weekday Ridership estimate of 15,000 to 20,000 riders per day



Beauregard Corridor Small Area Plan Corridor C Transitway – Recommended Operation

BRT Characteristics








Streetcar Characteristics








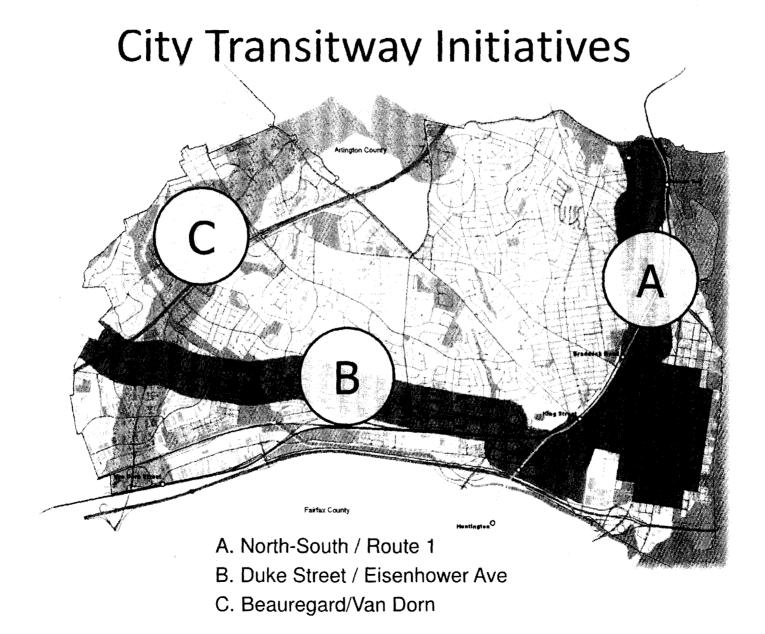
Station Characteristics







ATTACHMENT B



۱



MEMORANDUM

TO:	Jim Maslanka Steve Sindiong City of Alexandria	■ Suite 400 13221 Woodland Park Rd Herndon, Virginia
FROM:	David Whyte Paul Elman Erin Murphy Kimley-Hom and Associates, Inc.	20171
DATE:	April 11, 2011 Updated May 12, 2011	
SUBJECT:	Draft Selection of Preferred Alternative for Transitway Corridor C (Beauregard/Van Dorn Corridor)	

Executive Summary

This technical memorandum is part of the City of Alexandria High Capacity Transitway Corridor Feasibility Study. The memorandum describes the process that led to the identification of a preliminary preferred alternative for Transitway Corridor C (the Beauregard/Van Dorn corridor) based on an alternatives screening process.

A baseline alternative (B) and three build alternatives (D, E, and G) were screened using a set of detailed evaluation criteria. The application of the screening criteria to each of the build alternatives resulted in Alternative D being ranked the highest, as shown in Chart 1. Based on the evaluation using the screening criteria and comments received from the project's Corridor Working Group (CWG) and the public, a preliminary preferred alternative and phasing strategy was identified. Alternative D (Bus Rapid Transit connecting to the Pentagon/Pentagon City and Shirlington) is recommended as the preferred alternative for implementation of transit in dedicated lanes in Corridor C. Alternative D should be constructed in a manner that does not preclude future implementation of streetcar in the corridor. The results of the Corridor C alternative scoring will be presented at the May 19, 2011 CWG meeting.

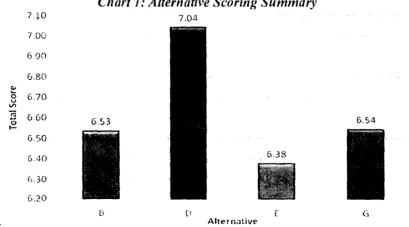


Chart 1: Alternative Scoring Summary

TEL 703 674 1300 FAX 703 674 1350



INTRODUCTION

As part of the City of Alexandria High Capacity Transitway Corridor Feasibility Study, transitway alternatives were developed for Corridor C (the Beauregard/Van Dorn corridor). Alternatives included the consideration of a specific alignment, set of regional connections, and transit mode technologies. A preliminary screening was undertaken to begin the evaluation process and resulted in the identification of a baseline and three distinct build alternatives for further study. The process by which the baseline and three build alternatives were developed is documented in a study memorandum dated February 28, 2011¹.

The baseline and three build alternatives were screened with a set of detailed evaluation criteria. These alternatives and the secondary screening were presented to the High Capacity Transit Corridor Work Group (CWG) at the CWG meeting held on March 17, 2011. The CWG and the public were given an opportunity to provide comments within a specified review period.

Following the comment period and CWG meeting, City of Alexandria staff and Kimley-Horn met to discuss feedback received as well as the results of the secondary screening. Using information collected during the CWG meeting, from public comments, and from the meeting with the City, a preliminary preferred alternative and phasing strategy was identified. This memorandum briefly summarizes the process and the results of the secondary screening that lead to the selection of a preliminary preferred alternative.

Alternatives

The baseline alternative for the secondary screening is Alternative B, which is shown in **Figure 1**. Alternative B consists of a rapid bus operating in mixed-flow traffic. It assumes connections to Shirlington and Pentagon/Pentagon City. The City of Alexandria will implement some elements of Alternative B through the TIGER grant-funded Van Dorn/Beauregard Transit Improvements Project. The improvements to be implemented with the TIGER grant-funded project include transit signal priority, queue jump lanes, and enhanced bus stops at selected locations along Van Dorn Street and Beauregard Street. Locations for the aforementioned elements within the Van Dorn/Beauregard Transit Improvements Project are shown in **Figure 2**. The three build alternatives selected for secondary screening are shown in **Figures 3**, **4**, and **5**, and described briefly below:

- Alternative D: Bus Rapid Transit (dedicated lanes) connecting to Pentagon/Pentagon City and Shirlington
- Alternative E: Bus Rapid Transit (dedicated lanes) connecting to Pentagon/Pentagon City and Streetcar (dedicated lanes) connecting to Mark Center and the Rayburn Avenue area along Beauregard Street
- Alternative G: Streetcar (dedicated lanes) connecting to Columbia Pike

¹ Memorandum is available on the City of Alexandria's project website, www.alexandriaya.gov/highcapacitytransit



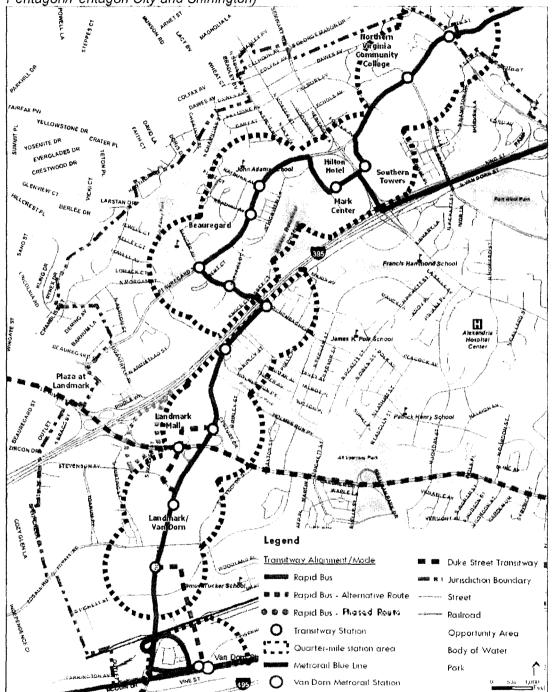
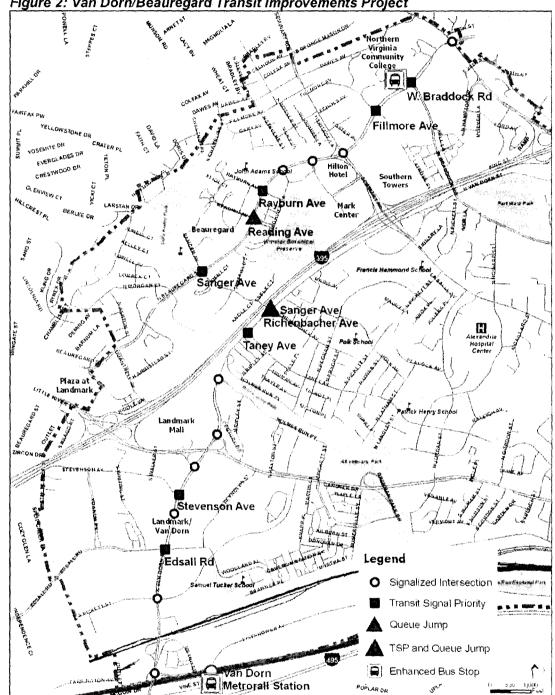


Figure 1: Alternative B - Baseline (Rapid Bus in Mixed-Flow connecting to Pentagon/Pentagon City and Shirlington)







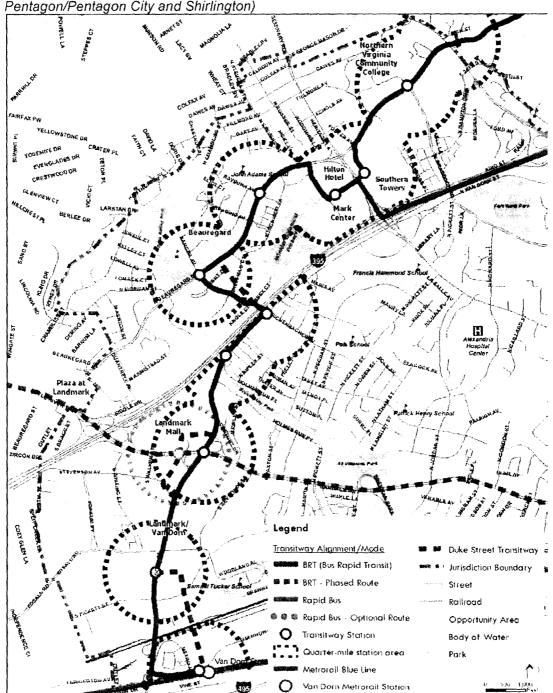


Figure 3: Alternative D (Bus Rapid Transit (dedicated lanes) connecting to Pentagon/Pentagon City and Shirlington)



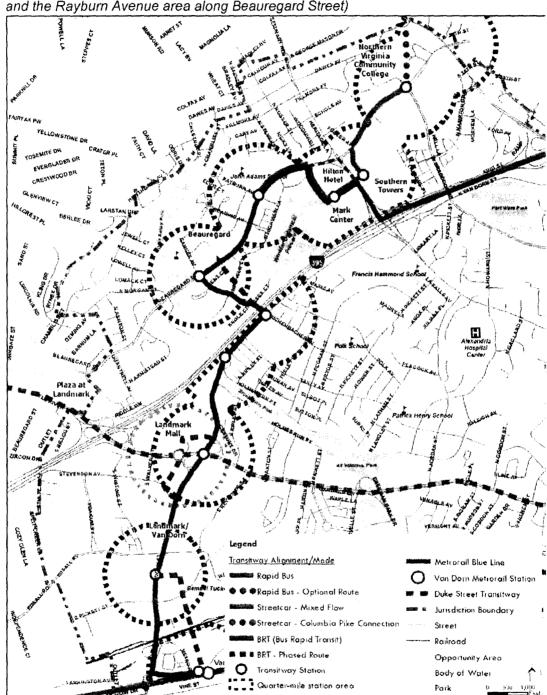


Figure 4: Alternative E (Bus Rapid Transit (dedicated lanes) connecting to Pentagon/Pentagon City and Streetcar (dedicated lanes) connecting to Mark Center and the Rayburn Avenue area along Beauregard Street)



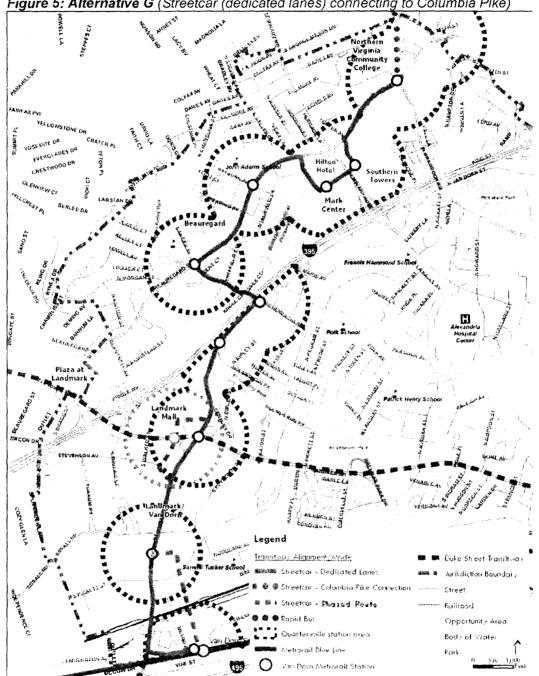


Figure 5: Alternative G (Streetcar (dedicated lanes) connecting to Columbia Pike)

18



Evaluation Criteria

The evaluation criteria to be used in the study were presented to the CWG at the November 18, 2010 meeting². The evaluation criteria developed for this study are modeled after those used in a standard Federal Transit Administration (FTA) Alternatives Analyses and are divided into four major groups: effectiveness, impacts, cost effectiveness, and financial feasibility. **Table 1** shows the detailed evaluation and screening criteria by group along with the measurement method for evaluation. Screening criteria were selected for the preliminary review of alternatives. All criteria with the exception of those in the financial feasibility group were used in the secondary comparative evaluation of the alternatives.

~~ ~			Evaluation	}	
General			For Use in	For Use in	
Evaluation Criteria	Criteria		Preliminary	Secondary	
		Evaluation Criteria	Screening of Concepts	Screening of Concepts	Measurement Method
Grouping	Sub-Group	Service to Population,	Concepts	Concepts	Tabulate population, employment, key
	Coverage	Employment, and Other Destinations	×	✓	destinations, and similar served by alternative
		Transit Connectivity	✓	~	Access to other transit services (existing and planned)
		Running-way Configuration(s)	E	~	Quantify amount of running-way that is dedicated and amount that is mixed-flow
		Corridor Length	e e e e e e e e e e e e e e e e e e e	 ✓ 	Measured length of the corridor (mi or feet)
Effectiveness Addresses stated transportation	Operations	Capacity	•	✓	Potential corridor capacity (hourly) based on mode technology, headways, and other conditions
		Interoperability		~	Identification of whether the chosen running-way configuration and transit mode technology are compatible with regionally planned systems
issues in the corridor		Avoidance of Congestion		~	Number and locations of level of service E/F intersections avoided
		Transit Travel Time	\checkmark	1	Transit travel time
		Intersection Priority	andri Annar Lana (Malaka - I a a mar I	✓	Percent of intersections where transit signal priority is needed and can be implemented successfully - notation of where it cannot be implemented successfully
		Ridership	•	✓	Forecast number of riders (estimated)
	Alignment	Geometrics		 ✓ 	Geometric quality of alignment
		Runningway Status		•	Percent of corridor to be located on new or realigned roadway
	Phasing	Phasing	-	~	Identification of ability to phase operations and implementation
Impacts Extent to which	Economic	Development Incentive		~	Perceived ability to encourage economic development
economics, environment, community, and	Natural Environ-	Natural Environment		······································	Summary of key environmental conditions affected (wetlands, floodplains, T&E, streams, and similar)
transportation are affected	mental	Parks and Open Space			Summary of parks and/or open spaces affected

Table 1: Evaluation Criteria

² Meeting minutes are available on the City of Alexandria's project website, <u>www.alexandriava.gov/highcapacitytransit</u>



Kimley-Horn and Associates, Inc.


General Evaluation Criteria Grouping	Criteria Sub- Group	Evaluation Criteria	For Use in Preliminary Screening of Concepts	For Use in Secondary Screening of Concepts	Measurement Method
	Neighbor- hood and Community	Property	4	~	Number, use type, and quantity of properties impacted with anticipated level of impact (right-of-way only, partial, or total take)
		Streetscapes	•	~	Impact to existing streetscapes
		Community Resources		✓	Number and location of historical, cultural, community, archaeological resources affected
Impacts (continued)		Demographics	*	~	Identification of impacts to special populations
Extent to which economics, environment, community, and transportation are affected		Noise and Vibration		✓	Summarize relative noise and vibration impacts of different mode types and corridor configurations
	Transport- ation	Traffic Flow Impact	~	-	Effect of transit implementation on vehicular capacity of corridor
		Traffic Signals	•	•	Number of existing signalized intersections affected by transit, identification of need for new signal phases, and number/location of new traffic signals needed to accommodate transit
		Multimodal Accommodation		 ✓ 	Impacts to, and ability to accommodate bicycles and pedestrians
		Parking	•	1	Impacts to parking
Cost		Capital cost	✓	 ✓ 	Order of magnitude capital cost for corridor (stations, running-way, etc.)
Effectiveness Extent to which the		Right-of-Way Cost			Order of magnitude for right-of-way acquisition
costs are	Cost	Operating cost	•	1	Order of magnitude operating cost
commensurate with their benefits		Order of Magnitude Operating Cost Per Rider		· · · · · · · · · · · · · · · · · · ·	Order of magnitude cost per rider
Financial Feasibility Cost of system/ concept is in alignment with available funding	Funding	Funding		•	Availability of specific funding sources
		Private Capital Incentive			Ability to attract private capital investment and innovative procurement

Table 1: Evaluation Criteria (continued)

Secondary Screening

The baseline alternative and three selected alternatives were evaluated based on the secondary screening criteria shown in **Table 2³**. Comparative ratings of best, fair, and poor were applied to each alternative. A summary of the ratings for each alternative is shown in **Table 2**.

³ Opinions of probable cost for each alternative were based on year 2010 dollars and do not include additional contingency or escalation to a future year mid-point of construction. Cost assumptions do not include costs for major utility relocations/new service or roadway/streetscape improvements that may be implemented concurrently, but are not required for the transit project. Alignments designated as "optional" are not included in the cost assumptions. Costs assume that Arlington County extends Columbia Pike to Northern Virginia Community College.



Screening Criteria			Alternative				
			B (baseline)	D	E	G	
		Transit Mode:	Rapid Bus (mixed)	BRT (mixed & dedicated)	Streetcar (mixed) & BRT (mixed & dedicated)	Streetcar (dedicated)	
Group	Sub-Group	Northern Connection:	Shirlington & Pentagon	Shirlington & Pentagon	Columbia Pike & Pentagon	Columbia Pike	
	<u> </u>	Service to Regional Destinations	•	٠	•		
	Coverage	Service to Population, Employment, & Retail in the Corridor	•	•	•	•	
1	ø	Transit Connectivity	•	•	•	•	
		Running-way Configuration(s)	0	٠		•	
		Corridor Length	•	•	•	•	
Effectiveness		Capacity	٠	•	•	•	
	Operations	Interoperability	•	٠	•	•	
		Avoidance of Congestion	•	•	•	•	
		Transit Travel Times in Corridor	•	۲	•	•	
		Transit Travel Times between Terminii	0	٠	٠	0	
		Ridership	0	٠	•	•	
		Intersection Priority	0	٠	•	•	
	A 1:	Alignment Quality	•	۲	. •	•	
	Alignment	Runningway Status	٠	٠	•	•	
	Phasing	Phasing	٠	٠	0	0	
Impacts	Economic	Development Incentive	0	•	•	•	
	Natural	Natural Environment		•	0	•	
	Environ- ment	Parks and Open Space		•	•	•	
Key to	Ratings						
	Best	F air			Poor 🔿		

Table 2: Secondary Screening Summary



Screening Criteria		Alternative				
			B (baseline)	D	E	G
		Transit Mode:	Rapid Bus (mixed)	BRT (mixed & dedicated)	Streetcar (mixed) & BRT (mixed & dedicated)	Streetcar (dedicated)
Group	Sub-Group	Northern Connection:	Shirlington & Pentagon	Shirlington & Pentagon	Columbia Pike & Pentagon	Columbia Pike
N	Neighbor-	Property	•	•	•	0
	hood	Streetscape	٠	•	•	•
		Community Resources	•	•	•	•
Impacts Comr	and Community	Demographies		•	•	•
		Noise and Vibration	0	•	•	٠
	Transportation	Traffic Flow Impact	0	•	•	
		Traffic Signals	•	0	0	0
		Multimodal Accommodation	0	٠	•	
	–	Parking	٠	•	•	•
Cos	C Co	Capital Cost		•	•	0
t Effe	st Effe	Right-of-Way Cost		٠	0	0
Cost Effectiveness	Cost Effectiveness	Operating Cost	• •	٠	•	
	ess	Order of Magnitude Operating Cost per Rider	0	•	0	٠
Key to	Ratings					
	Best	F air	0		Poor ()	

Table 2: Secondary Screening Summary (continued)

Scoring

A numeric score was applied to the ratings. Best scored a three, fair scored a two, and poor scored a one. The scores were used to numerically compare the alternatives by criteria group (effectiveness, impacts, cost effectiveness) and overall (combined criteria groups). Based on feedback from the City, CWG, public, and from experience on similar projects, several evaluation criteria were identified as being of greater importance within each criteria group. These evaluation criteria were doubly weighted as compared to the other evaluation criteria:

- Transit travel times in corridor
- Transit travel times between termini
- Ridership

Kimley-Horn

and Associates, Inc.

- Phasing
- Traffic flow impact
- Capital cost
- Right-of-way cost
- Operating cost

The total scores for each criteria group were averaged (total of individual scores divided by the number of criteria multiplied by the weights) so that each of the three criteria groups would be weighted equally when compared to one another. The average scores from the three criteria groups were added to create a total score for each alternative. The resulting scores (and ranks, based on score) are shown in **Table 3** and **Chart 2**.

Table 3: Scoring Summary							
	Alternative						
	B (baseline)	D	E	G			
Transit Mode:	Rapid Bus (mixed)	BRT (mixed & dedicated)	Streetcar (mixed) & BRT (mixed & dedicated)	Streetcar (dedicated)			
Northern Connection:	Shirlington & Pentagon	Shirlington & Pentagon	Columbia Pike & Pentagon	Columbia Pike			
Screening Criteria Croup	Average Score						
Effectiveness	1.95	2.60	2.65	2.30			
Impacts	2.15	2.15	2.15	2.38			
Cost Effectiveness	2.43	2.29	1.57	1.86			
Average Score	2.18	2.35	2.13	2.18			
Total Score	6.53	7.04	6.38	6,54			
Rank	3	1	4	2			

Table 3: Scoring Summary



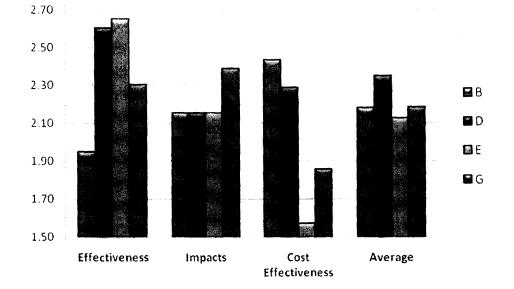


Chart 2: Scoring Summary by Group

Results and Recommendation

The following summarizes a discussion among City of Alexandria staff and Kimley-Horn regarding the secondary screening and selection of a preferred alternative.

Alternative D: Bus Rapid Transit connecting to Pentagon/Pentagon City and Shirlington

- Pros
 - Highest total score of all alternatives studied (including baseline)
 - Second-highest or better score for each screening criteria group
 - Short travel time in corridor and between termini
 - Lowest capital cost of the three build alternatives
- Cons
 - Lowest level of development incentive
 - Lowest ridership projection
 - Does not provide regional streetcar connectivity
- Recommendation: Alternative D is the preferred alternative for implementation of transit in dedicated lanes in Corridor C. Alternative D should be constructed in a manner that does not preclude future implementation of streetcar in the corridor.

Alternative E: <u>Bus Rapid Transit connecting to Pentagon/Pentagon City and Streetcar</u> <u>connecting the Mark Center/the Rayburn Avenue area of Beauregard Street and</u> <u>Columbia Pike</u>

- Pros
 - Highest score in the effectiveness group
 - Serves local and regional destinations well and has short travel times in corridor and on Bus Rapid Transit to Pentagon/Pentagon City
 - Lower capital cost than Alternative G
 - Attractive to development in the Beauregard corridor
 - Regional streetcar connectivity



- Cons
 - Lowest total score of three build alternatives
 - Lowest score in the cost effectiveness group
 - Highest operations cost of three alternatives
 - Long travel times between termini on streetcar
 - Duplicative service in Beauregard corridor between Mark Center and Rayburn Avenue
- Recommendation: Columbia Pike streetcar extension to Mark Center and the Rayburn Avenue area of Beauregard Street could be implemented as a second phase of transit in Corridor C, should future conditions support additional transit service implementation.

Alternative G: Streetcar connecting to Columbia Pike

- Pros
 - Highest score in the impact group
 - Lowest operational cost
 - Short travel times in corridor
 - Highest level of development incentive
 - Highest ridership projections
 - Interface with regional streetcar network
- Cons
 - Lowest score in the effectiveness group
 - Longest travel times between termini
 - Highest capital cost and largest maintenance facility needed
- Recommendation: If future conditions support additional transit service in Corridor C, implement the streetcar extension element of Alternative E prior to full corridor streetcar implementation. If Alternative G is implemented fully, Bus Rapid Transit service is likely to be discontinued between Mark Center and the Van Dorn Metrorail station.

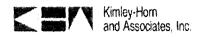
Conclusions and Next Steps

The results of the secondary screening evaluation and scoring show that Alternative D, Bus Rapid Transit service connecting to Columbia Pike and Pentagon/Pentagon City, scores the highest of the three build alternatives in the cost effectiveness group and in total score. Based on the results of the secondary screening and scoring, CWG and public comments, and discussions between City of Alexandria staff and Kimley-Horn, it is recommended that Alternative D (Bus Rapid Transit connecting to Pentagon/Pentagon City and Shirlington) be selected as the preferred alternative for implementation of transit in dedicated lanes in Corridor C. Alternative D is an effective high-quality and high-capacity transit service and would operate in dedicated lanes. It would have a significantly lower construction cost than rail alternatives that were studied.

Based on an understanding of transit projects recently awarded funds by the Federal Transit Administration (FTA), lower cost projects with high levels of effectiveness are more attractive than higher cost projects with similar levels of effectiveness. Additionally, recent FTA awards have indicated that lower cost projects have had higher levels of federal funding participation (as a percentage of overall cost) than more capital-intensive (expensive) projects.

The pursuit of Alternative D would not preclude an extension of the Columbia Pike streetcar to

25



the Mark Center/Rayburn Avenue area (streetcar element of Alternative E) or later extension of streetcar service to the Van Dorn Metrorail station. These streetcar projects could be pursued when conditions warrant their consideration. Future conditions that have the potential to affect the decision to pursue rail transit in Corridor C include:

- Columbia Pike streetcar completion to Northern Virginia Community College
- Ridership in-excess of what can be served practically (based on vehicle capacities and maintainable headways) with buses in Corridor C
- Demand for additional transit services in, and connecting to Corridor C
- Rising operating costs due to inefficient rubber tire operations

The results of the Corridor C alternative scoring will be presented at the May 19, 2011 CWG meeting.



the Mark Center/Rayburn Avenue area (streetcar element of Alternative E) or later extension of streetcar service to the Van Dorn Metrorail station. These streetcar projects could be pursued when conditions warrant their consideration. Future conditions that have the potential to affect the decision to pursue rail transit in Corridor C include:

- Columbia Pike streetcar completion to Northern Virginia Community College
- Ridership in-excess of what can be served practically (based on vehicle capacities and maintainable headways) with buses in Corridor C
- Demand for additional transit services in, and connecting to Corridor C
- Rising operating costs due to inefficient rubber tire operations

The results of the Corridor C alternative scoring will be presented at the May 19, 2011 CWG meeting.

ATTACHMENT D

Transitway Corridor Feasibility Study

Summary of Public Comments (Prior to 08/18/2011)

Phasing

- Need for a multi-phased approach to implementing the transitway
- Start out with something smaller, not high capacity transit
- Look at phasing the system, starting with express bus or Bus Rapid Transit, then building a streetcar as ridership increases
- Need to understand where people are and where they want to go

Connectivity

- Provide connectivity to local activity centers in Alexandria, Arlington, and Fairfax
- Need to serve local residents first, then regional
- Question as to the value of serving the Pentagon
- The high capacity transit system needs to be designed to serve both local residents (to get to area activity centers) as well as regional trips
- Important to consider pedestrian and bicycle connectivity to the system

Mode and Operation

- Need something that is permanent, like streetcars, that will attract visitors and development
- Need to know ridership before dismissing streetcars
- Make sure that there is a seamless connection between the three corridors and modes
- The system needs to be of high quality to attract choice riders
- Need dedicated lanes for system effectiveness
- Use existing travel lanes to accommodate dedicated lanes rather than widening the road
- Transit needs to operate at high frequencies throughout the day, and not just during peak periods

Impacts

- Do not reduce or impact current local transit services after high capacity transit is implemented
- Need to understand the impacts of the BRAC facility, especially to the roadway system. Don't worsen the traffic impacts, especially after BRAC opens.
- Sanger Avenue cannot handle a transitway it's already constrained and there are potential environmental impacts to Holmes Run
- Concern regarding intersection of Sanger and Van Dorn which is already congested, and its ability to accommodate high capacity transit
- Concern about impacts to trees along Beauregard Street
- Need to minimize the negative impacts to the west end it's already being affected by BRAC
- A streetcar system is too expensive
- Concern about the high cost of implementing a streetcar system in dedicated lanes

SPEAKER'S FORM
DOCKET ITEM NO.
<u>PLEASE COMPLETE THIS FORM AND GIVE IT TO THE CITY CLERK</u> <u>BEFORE YOU SPEAK ON A DOCKET ITEM</u>
PLEASE ANNOUNCE THE INFORMATION SPECIFIED BELOW PRIOR TO SPEAKING.
1. NAME: M Cathanine MSKar
2. ADDRESS: 2200 Clarendon Blvd Ste 1300 Arl, VA 22201
TELEPHONE NO. 703.528.4700 E-MAIL ADDRESS: COUSKAR Dar 1. Hulan/ AWYERS. COM
3. WHOM DO YOU REPRESENT, IF OTHER THAN YOURSELF?
JBG, Duke Realty, Hekenian, Southern Towers, Home Paperti a
4. WHAT IS YOUR POSITION ON THE ITEM? FOR: AGAINST: OTHER:
5. NATURE OF YOUR INTEREST IN ITEM (PROPERTY OWNER, ATTORNEY, LOBBYIST, CIVIC INTEREST, ETC.):
6. ARE YOU RECEIVING COMPENSATION FOR THIS APPEARANCE BEFORE COUNCIL? YES NO

This form shall be kept as a part of the permanent record in those instances where financial interest or compensation is indicated by the speaker.

A maximum of three minutes will be allowed for your presentation, except that one officer or other designated member speaking on behalf of each *bona fide* neighborhood civic association or unit owners' association desiring to be heard on a docket item shall be allowed five minutes. In order to obtain five minutes, you must identify yourself as a designated speaker, and identify the neighborhood civic association or unit owners' association you represent, at the start of your presentation. If you have a prepared statement, please leave a copy with the Clerk.

Additional time not to exceed 15 minutes may be obtained with the consent of the majority of the council present; provided notice requesting additional time with reasons stated is filed with the City Clerk in writing before 5:00 p.m. of the day preceding the meeting.

The public normally may speak on docket items only at public hearing meetings, and not at regular legislative meetings. Public hearing meetings are usually held on the Saturday following the second Tuesday in each month; regular legislative meetings on the second and fourth Tuesdays in each month. The rule with respect to when a person may speak to a docket item at a legislative meeting can be waived by a majority vote of council members present but such a waiver is not normal practice. When a speaker is recognized, the rules of procedures for speakers at public hearing meetings shall apply. If an item is docketed *for public hearing* at a regular legislative meeting, the public may speak to that item, and the rules of procedures for speakers at public hearing meetings shall apply.

In addition, the public may speak on matters which are not on the docket during the Public Discussion Period at public hearing meetings. The mayor may grant permission to a person, who is unable to participate in public discussion at a public hearing meeting for medical, religious, family emergency or other similarly substantial reasons, to speak at a regular legislative meeting. When such permission is granted, the rules of procedures for public discussion at public hearing meetings shall apply.

Guidelines for the Public Discussion Period

(a) All speaker request forms for the public discussion period must be submitted by the time the item is called by the city clerk.

(b) No speaker will be allowed more than three minutes; except that one officer or other designated member speaking on behalf of each *bona fide* neighborhood civic association or unit owners' association desiring to be heard during the public discussion period shall be allowed five minutes. In order to obtain five minutes, you must identify yourself as a designated speaker, and identify the neighborhood civic association or unit owners' association or unit owners' association.

(c) If more speakers are signed up than would be allotted for in 30 minutes, the mayor will organize speaker requests by subject or position, and allocated appropriate times, trying to ensure that speakers on unrelated subjects will also be allowed to speak during the 30 minute public discussion period.

(d) If speakers seeking to address council on the same subject cannot agree on a particular order or method that they would like the speakers to be called on, the speakers shall be called in the chronological order of their request forms' submission.

(e) Any speakers not called during the public discussion period will have the option to speak at the conclusion of the meeting, after all docketed items have been heard.

SPEAKER'S FORM

DOCKET ITEM NO. /Z

<u>PLEASE COMPLETE THIS FORM AND GIVE IT TO THE CITY CLERK</u> <u>BEFORE YOU SPEAK ON A DOCKET ITEM</u>

PLEASE ANNOUNCE THE INFORMATION SPECIFIED BELOW PRIOR TO SPEAKING.

1. NAME:	KAYFFINAN	
2. ADDRESS: 4.5.20	LANTERN PLACE ALEX, VA	
TELEPHONE NO.	E-MAIL ADDRESS:	
	IF OTHER THAN YOURSELF?	
4. WHAT IS YOUR POSITION ON		
5. NATURE OF YOUR INTEREST INTEREST, ETC.):	IN ITEM (PROPERTY OWNER, ATTORNEY, LOBBYIST, CIVIC	

COLLEGE REPROSENTATIVE

6. ARE YOU RECEIVING COMPENSATION FOR THIS APPEARANCE BEFORE COUNCIL? YES <u>>></u> NO _____

This form shall be kept as a part of the permanent record in those instances where financial interest or compensation is indicated by the speaker.

A maximum of three minutes will be allowed for your presentation, except that one officer or other designated member speaking on behalf of each *bona fide* neighborhood civic association or unit owners' association desiring to be heard on a docket item shall be allowed five minutes. In order to obtain five minutes, you must identify yourself as a designated speaker, and identify the neighborhood civic association or unit owners' association you represent, at the start of your presentation. If you have a prepared statement, please leave a copy with the Clerk.

Additional time not to exceed 15 minutes may be obtained with the consent of the majority of the council present; provided notice requesting additional time with reasons stated is filed with the City Clerk in writing before 5:00 p.m. of the day preceding the meeting.

The public normally may speak on docket items only at public hearing meetings, and not at regular legislative meetings. Public hearing meetings are usually held on the Saturday following the second Tuesday in each month; regular legislative meetings on the second and fourth Tuesdays in each month. The rule with respect to when a person may speak to a docket item at a legislative meeting can be waived by a majority vote of council members present but such a waiver is not normal practice. When a speaker is recognized, the rules of procedures for speakers at public hearing meetings shall apply. If an item is docketed *for public hearing* at a regular legislative meetings shall apply.

In addition, the public may speak on matters which are not on the docket during the Public Discussion Period at public hearing meetings. The mayor may grant permission to a person, who is unable to participate in public discussion at a public hearing meeting for medical, religious, family emergency or other similarly substantial reasons, to speak at a regular legislative meeting. When such permission is granted, the rules of procedures for public discussion at public hearing meetings shall apply.

Guidelines for the Public Discussion Period

(a) All speaker request forms for the public discussion period must be submitted by the time the item is called by the city clerk.

(b) No speaker will be allowed more than three minutes; except that one officer or other designated member speaking on behalf of each *bona fide* neighborhood civic association or unit owners' association desiring to be heard during the public discussion period shall be allowed five minutes. In order to obtain five minutes, you must identify yourself as a designated speaker, and identify the neighborhood civic association or unit owners' association or unit owners' association or unit owners' association.

(c) If more speakers are signed up than would be allotted for in 30 minutes, the mayor will organize speaker requests by subject or position, and allocated appropriate times, trying to ensure that speakers on unrelated subjects will also be allowed to speak during the 30 minute public discussion period.

(d) If speakers seeking to address council on the same subject cannot agree on a particular order or method that they would like the speakers to be called on, the speakers shall be called in the chronological order of their request forms' submission.

(e) Any speakers not called during the public discussion period will have the option to speak at the conclusion of the meeting, after all docketed items have been heard.

SPEAKER'S FORM

DOCKET ITEM NO. 12 <u>PLEASE COMPLETE THIS FORM AND GIVE IT TO THE CITY CLERK</u> <u>BEFORE YOU SPEAK ON A DOCKET ITEM</u>.

PLEASE ANNOUNCE THE INFORMATION SPECIFIED BELOW PRIOR TO SPEAKING.

- 1. NAME: Raymond Mui
- 2. ADDRESS: 3000 Business Center Drive, Alexandria, VA 22314

 TELEPHONE NO. 703-746-5639
 E-MAIL: raymond.mui@alexandriava.gov

- 3. WHOM DO YOU REPRESENT, IF OTHER THAN YOURSELF? Alexandria Transit Company
- 4. WHAT IS YOUR POSITION ON THE ITEM? For
- 5. NATURE OF YOUR INTEREST IN ITEM (PROPERTY OWNER, ATTORNEY, LOBBYIST, CIVIC INTEREST, ETC.): Public Transit Agency
- 6. ARE YOU RECEIVING COMPENSATION FOR THIS APPEARANCE BEFORE COUNCIL? Yes

This form shall be kept as a part of the permanent record in those instances where financial interest or compensation is indicated by the speaker.

A maximum of three minutes will be allowed for your presentation, except that one officer or other designated member speaking on behalf of each *bona fide* neighborhood civic association or unit owners' association desiring to be heard on a docket item shall be allowed five minutes. In order to obtain five minutes, you must identify yourself as a designated speaker, and identify the neighborhood civic association or unit owners' association you represent, at the start of your presentation. If you have a prepared statement, please leave a copy with the Clerk.

Additional time not to exceed 15 minutes may be obtained with the consent of the majority of the council present; provided notice requesting additional time with reasons stated is filed with the City Clerk in writing before 5:00 p.m. of the day preceding the meeting.

The public normally may speak on docket items only at public hearing meetings, and not at regular legislative meetings. Public hearing meetings are usually held on the Saturday following the second Tuesday in each month; regular legislative meetings on the second and fourth Tuesdays in each month. The rule with respect to when a person may speak to a docket item at a legislative meeting can be waived by a majority vote of council members present but such a waiver is not normal practice. When a speaker is recognized, the rules of procedures for speakers at public hearing meetings shall apply. If an item is docketed *for public hearing* at a regular legislative meeting, the public may speak to that item, and the rules of procedures for speakers at public hearing meetings.